FORREST BLOCK OWNERS

| Allot | Street Name | Occupier | Owner | Business type | Date |
|-------|-------------|--------------------------|-------------------|------------------------|-------------------|
| 1 | Station St | SANDERSON | | land | 1890 |
| | | SANDERSON, Mrs Elenor | | Store | 1899 |
| | | GRANT | | | |
| | | MUIR, Archibald | Sanderson | Store | 1904- |
| | | WARD, George & Daisy | | Store | -1962 |
| | | HANNEMANN, Gerhard | | Store | 19/10/1962 - 1964 |
| | | MORONEY, Ron & Dorothy | | General store | 18/11/1964 - |
| | | WEIBERG, | | General store | |
| | | | | | |
| | | | | | |
| | Station St | SIMMONS, | | BUILT HOUSE? | |
| | | FOX, Cyril & Marj | Married c.1945 | Dwelling | |
| | | | | | |
| | Station St | FRIZON, Mrs | | Confectionary Store | 1924 |
| | | FRIZON, Mrs | | Store & Post Office | 1943 |
| | | PARK, David & Thyra | | Store & Post Office | |
| | | DIXON, Bill & Roma | | Store & Post Office | |
| | | PESKETT, Clem & Patricia | | Post Office | |
| | | | | | |
| | | | | | |
| | | | | | |
| | Station St | ARMISTEAD, | | Dwelling | |
| | | | | | |
| | Station St | HARRINGTON | (saw mill house?) | dwelling | |
| | | TROY, Harry | | | |
| | | | | | |
| | Station St | WHITEHEAD, Frank Snr | | Bus service & dwelling | 1944??? |
| | | | | | |
| | Station St | JACKSON | | | |
| | Station St | Old Police Station | (GRANT owned) | | |
| | Station St | McGINTY | (GRANT Owned) | Dwelling | 1955? |
| | | STEPHENS, Ivan | | Dwelling | 1955? |
| | | (Melb people) | | | 1965? |
| | | | | Dwelling | 19/2() |
| | Station St | GRANT, Doug | | Dwelling | |
| | Station St | | | | 10542 |
| | | JENNINGS, Hec & May | | Dwelling | 1954? |

| | Station St | GREEN, Robert | | Dwelling & bank | |
|----------|----------------|---------------------------------------|----------------------------|-----------------------------------|--------------------|
| | | EVANS, Les | | Dwelling | |
| | | Commercial Bank | | Bank | 1903-1950s |
| | | ? | | Part of bank – barber's shop | 1950's |
| | | JENNER, Jackie | | Part of bank – electrical shop | 1955- |
| | | (demolished) | | Bank | 1981 |
| | | · · · · · · · · · · · · · · · · · · · | | | |
| 12 – 14 | Station St | PENGILLEY, William | | land | 1891 land sale map |
| | | PENGILLEY, William | | Store | 1906 |
| | | PENMAN, Tom | PENGILLEY, William | Store | |
| | | FLETCHER, Tom | | Store | 1912 |
| | | GREEN, R J | | store | |
| | | COUGLE, George | | Bakery, store & dwell | 1950 |
| | | NEALE, Norm & Val | | Store & dwelling | |
| | | Tastrol Estates P/L | | Store & dwelling | 13/10/1964. |
| | | HANDS, Elizabeth | | Store & dwelling | 1965-1966 |
| | | BARWOOD, William & Lillian | | Store & dwelling | 1967 – c.1970 |
| | | | | | |
| | Station St | SHANAHAN, Nicholas | | Bakery | 1905 |
| | | WILLS, George | | Bakery | -1914 |
| | | FLETCHER, William | | Bakery, store (next door) | |
| | | KEANE | | baker | |
| | | GREGG, | | baker | |
| 12 - 13 | | AMBLER, Cyril | | Bakery, store & dwell | 1946 - 1948 |
| 12 – 13? | | COUGLE, George | Ambler | Bakery, store & dwell | 1949 -1950 |
| 12 – 13? | | COUGLE, George | | Bakery, store & dwell | 1950 |
| 12 | | PITKETHLEY, David | | bakery | 1951 - 1964 |
| 13 | | PITKETHLEY, David | | New bakery then fire destroyed it | 1965? |
| 14 | Station St | MULGREW | | | |
| 17 | | PITKETHLEY | | dwelling | |
| · | | | | | |
| 16? | Station St | SPRIGG, Fred | Sanderson | Butcher | 1902 - 1903 |
| 16 | | MUIR, Archibald | Sanderson | butcher | 1903 -1918 |
| | | MUIR, James | | Butcher | 1918 -1954 |
| 15-17 | | GOURLEY, Eric | butcher in Green's cottage | butcher | 1928 – 1962? |
| 15-17 | Or top street? | RAY, Doug | Shop | Butcher | 1962 |
| 15-17 | | GREGG, Tom | Dwelling | - | 1962 |

| 15 | | ARMISTEAD, Ernie | | | 11/2/1966 |
|----|---------------------|-----------------------|-------------------|------------------|-----------|
| 16 | | ARMISTEAD, Ernie | | | 11/2/1966 |
| 17 | | ARMISTEAD, Ernie | | | 11/2/1966 |
| | | | | | |
| 17 | | Infant Welfare Centre | | | |
| | | Otway Retreat | | | |
| | | | | | |
| 18 | Station St | Hotel | | | |
| | | | | | |
| | Upper Station St | RUMBOLD | | | |
| | | | | | |
| | Upper Station | CARDWELL | | | |
| | | CREELMAN? | | | |
| | | | | | |
| | Upper Station | TREW | | | |
| | | | | | |
| | Upper Station | Oddfellows Lodge | | | |
| | •• | × | | | |
| | Upper Station | Public Hall | | | |
| | •• | Now new house | | | |
| | | | | | |
| | Upper Station | Church | | | |
| | | | | | |
| | Upper Station | Church Manse | | | |
| | | MARRINER, Hec | | | |
| | | | | | |
| | Upper Station | POLICE | | | |
| | | | | | |
| | Frizon St | TEBBLE, Harry | | | |
| | | · · · · · | | | |
| | Frizon St | OSBORNE, Ernie | | | |
| | | | | | |
| | Frizon St | FRIZON / GRAY | | | |
| | | | | | |
| | Frizon St | TREW | | | |
| | | | | | |
| | Frizon St | MARRINER, Hope | | | |
| | Grant St | BRADY, Terry | | Cottage & garage | 1928-1936 |
| | Signi Or | LESLIE, Bob | Leased from Brady | Garage | 1020-1000 |

| | | WHELAN, Annie | General Store | 1947 - 1949 |
|-----------|----------|-------------------------------------|----------------------------------|-----------------|
| | | STEVENSON, Hec | General Store | 1949 - 1955 |
| | | VOAKE, Martin & Joan & Doris BENSON | General Store | 3/2/1955 - 1960 |
| | | BRAY, Louis & Vida | General Store | 1960 - 1963 |
| | | CLARKSON, Keith & Lynette | General Store | 1963 |
| | | GOULD, Les | | |
| | | LITTLE, Joe & Mary | | |
| | | BENNETT, Bill | | |
| | | GREAVES, N & V | | |
| | | FELL, Rose & Jim | General Store | 1985 |
| | | COVERDALE, T | | |
| | | HUNT, Peter & JOHNSTON, Janelle | | |
| | | | | |
| | Grant St | BROWN? | Dwelling | |
| | | REDFERN | Dwelling | |
| | | | | |
| | Grant St | | Vacant | |
| | | | | |
| | Grant St | GRAY | Dwelling | |
| | | | | |
| | Grant St | Church Manse | Dwelling | |
| | | ROCKETT, | Dwelling | |
| | | REDMAN, Ray | Dwelling | |
| | | TEBBLE, Ken | Dwelling | |
| | | | | |
| | Grant St | Church of England | Church | |
| | | | | |
| | Grant St | HOLT, Jack & Win | Dwelling & stables | |
| | | | | |
| | Grant St | Shire of Otway Depot | | |
| | | Public Hall | | |
| | | | | |
| | Grant St | School residence | built | 1906 |
| | | School residence | (in bad condition) | 1919 |
| | | School residence | Back verandah added | 1921 |
| | | School residence | (demolished for new infant room) | c.1961 |
| | Grant St | State School | | 1906 |
| South end | Grant St | JONES & JONES | Blacksmith | 1901-1920s |
| | 2.0 | ROURKE, Norm | New Dwelling | |

| | Forrest Medical Centre | | |
|----------|-------------------------------------------------------------------------------------------------------------------------------------------------------------------|---------------------------------------------------------------------------------------------------------------------------------------------------------------------------------------------------------------------------------------------------------------------------------------------------------------------------------------------------------------------------------------------------------------------------------------------------------------------------------------------------------------------------------------------------------------------------------------------------------------------------------------------------------------------------------------------------------------------------------------------------|--------------------------------------------------------------------------------------------------------------------------------------------------------------------------------------------------------------------------------------------------------------------------------------------------------------------------------------------------------------------------------------------------------------------------------------------------------------------------------------------------------------------------------------------------------------------------------------------------------------------------------------------------------------------------------------------------------------------------------------------------------------------------------------------------------------------------------------------------------------------------------------------------------------------------------------------------------------------------------------------------------------------------------------------------------------|
| | | | |
| Grant St | Tea Tree Cottage | | |
| | | | |
| Grant St | O'HANLON | | |
| | | | |
| Grant St | | | |
| | PEARCE | | |
| | TARRANT, Tom | | |
| | | | |
| Grant St | New house | | |
| | | | |
| Grant St | McGREE | | |
| | | | |
| Grant St | JACKSON (facing back lane) | | |
| | KEATING | | |
| | | | |
| Grant St | JENNINGS, Hec & May | | |
| | ROBINSON, Bob (Lands Dept or FC?) | Dwelling | 1975? |
| | | | |
| Grant St | | | |
| | JENNINGS, Hec & May | | 1949-1953 |
| | RIORDAN, George & Laura | Café & dwelling | 1953 |
| | (burnt down) | | 1958? |
| Cropt St | | | |
| Grant St | | Dualling | |
| | MILLER, BOD | Dweining | |
| Grant St | SANDERSON | | |
| Grant Ot | | Dwelling | |
| | | | |
| | | | |
| Grant St | Bush Nursing | Dwelling & consult room | |
| | DOWIE, Alec | Bush Nurse | |
| | | | |
| Grant St | DOWIE | Vacant | |
| | | | |
| Grant St | New house | | |
| Grant St | MUIR, James | Butcher | 1956 |
| | | | |
| | Grant St | Grant St Tea Tree Cottage Grant St O'HANLON Grant St PENMAN PEARCE TARRANT, Tom Grant St New house Grant St New house Grant St JACKSON (facing back lane) KEATING KEATING Grant St JACKSON (facing back lane) KEATING KEATING Grant St JENNINGS, Hec & May ROBINSON, Bob (Lands Dept or FC?) Grant St IRELAND, Bertie JENNINGS, Hec & May RIORDAN, George & Laura (burnt down) Grant St SANDERSON MILLER, Bob STURZIKER, Grant St Bush Nursing DOWIE, Alec DOWIE Grant St DOWIE | Grant St Tea Tree Cottage Grant St O'HANLON Grant St PENMAN Grant St New house Grant St New house Grant St McGREE Grant St JACKSON (facing back lane) KEATING Vacant block - sheds Grant St JENNINGS, Hec & May ROBINSON, Bob (Lands Dept or FC?) Dwelling Grant St IRELAND, Bertie Land Land Grant St IRELAND, George & Laura (burnt down) Café & dwelling Grant St SANDERSON MILLER, Bob Dwelling Grant St SANDERSON Grant St SANDERSON |

| | RAY, Doug | butcher | 1966? |
|----------|-----------------------------|----------------------|-------|
| | FOX, Marj & EVANS, Lorraine | Fish & Chip shop | |
| | Post Office & Store | PO, store & dwelling | |
| | | | |
| Grant S | | Dwelling | |
| | LOVE, Stan | Dwelling | |
| | | | |
| Grant S | | Otway Motors garage | |
| | McDOUNAGH | Garage & dwelling | |
| | MILVERTON, Tom | Garage & dwelling | |
| | BEATTIE, | Garage & dwelling | |
| | WHITEHEAD, Frank | Shed & dwelling | |
| | MARRINER, John | Shed & dwelling | |
| | | U | |
| Grant S | t COLES | | |
| | | | |
| Grant S | t JONES | garage | |
| 0.00 | | 90.090 | |
| Grant S | t Forest Commission | | |
| - Oran O | | | |
| Grant S | t WHELAN / MARRINER, Hope | | |
| Cidin 0 | STEPHENS | | |
| | UTER TENO | | |
| Grant S | t DYSON, Eileen | | |
| Oranic O | | | |
| Grant S | t vacant | | |
| Utanic U | Vacant | | |
| Grant S | t STEPHENS, Ivan | | |
| Glaint G | ROURKE, Alan & Joy | | |
| | ROORRE, Alan & Joy | | |
| Grant S | t OSBORNE | | |
| Glanito | | | |
| Grant S | t Vacant | | |
| Grant S | | | |
| Orrest O | | | |
| Grant S | t Vacant | | |
| 0 | | | |
| Grant S | t MARRINER | | |
| | | | |
| Grant S | t ATTWOOD | | |
| | | | |
| Henniga | in Cres MILLER, Ken | | |

| Н | ennigan Cres | HUTCHISON, William | | Dwelling & bootmaker's room on end of verandah | |
|----|--------------|------------------------------|--------------|------------------------------------------------|--|
| | | | | | |
| H | ennigan Cres | JACKSON | | | |
| | | STEWART, Des | | | |
| | | | | | |
| H | ennigan Cres | CURTIS | | | |
| | | WYND, Reg WASHINGTON, Jim | | | |
| | | WASHINGTON, Jim | | | |
| | | | | | |
| Н | ennigan Cres | WALKER | | | |
| | | TREW, Darkie | | | |
| | | GRANT | | | |
| | | GILL, Stan | | | |
| | | | | | |
| H | ennigan Cres | SMITH, Jack | | | |
| | | | | | |
| H | ennigan Cres | Vacant | | | |
| | - | | | | |
| H | ennigan Cres | Forest Commison House | INCOLL, Rod | | |
| | - | | CAHILL, John | | |
| В | lundy St | Shire Land | | | |
| | | | | | |
| В | lundy St | NEWCOMBE, Bill | | | |
| | | | | | |
| В | lundy St | McLACHLAN | | | |
| | | | | | |
| В | lundy St | KURZMAN | | | |
| | | | | | |
| В | lundy St | GOURLEY, Snr | | | |
| | | HOUGHTON | | | |
| | | | | | |
| B | lundy St | WOOD | | | |
| | | GOURLEY, Sid & Sally | | | |
| | | JENNINGS, Darryl & Heather | | | |
| | _ | | | | |
| T | urner Dr | DAY, Bill | | | |
| | | CLARKSON, Brett & Margie | | | |
| | | | | | |
| Ti | urner Dr | EVANS, Tich & Lorraine | | | |

| Turner Dr | TURNER, Jack & Phyllis | | | |
|----------------|-----------------------------|-----------|-----------|--|
| Tumer Di | TURINER, JACK & PHyllis | | | |
| Turn or Dr | | | | |
| Turner Dr | WASHINGTON, | | | |
| Turner Da | | | | |
| Turner Dr | HENRY, Ern | | | |
| Turn on Dr | | | Develling | |
| Turner Dr | GEAR, Ken | | Dwelling | |
| Turner Dr | | | | |
| Turner Dr | GEE, Theo | | | |
| Turner Dr | Farrat Commission | BEVERIDGE | | |
| Turner Dr | Forest Commission | | | |
| | | FULTON | | |
| | | NEWTON | | |
| Turner Dr | | | | |
| Turner Dr | ROURKE, Norm | | | |
| Turner Dr | | | | |
| Turner Dr | ROURKE, Arthur | | | |
| Turn or Dr | | | | |
| Turner Dr | JONES, Lloyd SIKATA, Joe | | | |
| | SIKATA, JOE | | | |
| Turner Dr | KENT | | | |
| Tumer Dr | PESCOTT, Trevor | | | |
| | | | | |
| Turner Dr | BOX, Bill | | | |
| | TURNER, Daryl & Sandra | | | |
| | | | | |
| Turner Dr | SPEIRS, Jim | | | |
| | BUCHANAN | | | |
| | DUCITANAN | | | |

| NAMES from SHIRE COLAC RATE BOOKS | | | |
|--------------------------------------|----------------------------------------------------------|------------|-------------|
| Alexander, K & M | Top of Otways café. Additions in 1991 | Barramunga | 1991 - 1995 |
| Ambler, Cyril | store, bakery, dwg. X out for George Cougle | Forrest | 1946 |
| Cougle, George & Doris | lessees. Shop, bakery etc. Owned by C. Ambler, Caulfield | Forrest | 1949 - 1950 |

| Cougle, George | store, bakery. Now own in full | Forrest | 1950 |
|-------------------------|-----------------------------------------------------------|------------|-------------|
| Cougle, George | store. Pencil-sold bakery to Pitkethley. Pt12 for L1100. | Forrest | 1951 |
| Cougle, George | store. O.T. Norm & Val Neale | Forrest | 1954 |
| Neale, Norman & Valerie | Cougle - store. X out for Norman & Valerie Neale | Forrest | 1958 |
| Bowman, Terence | Shop & dwelling | Forrest | 1924 - 1927 |
| Brady, Mary | storekeeper. X out for Robert Hartnett | Forrest | 1936-1945 |
| Bray, Louis & Vida | shop & dwg. X out for Keith & Lynette Clarkson 10/10/1963 | Forrest | 1962 |
| Bullen, Alexander | hotel. X out for Chas Sleith | Forrest | 1950 |
| Commercial Bank | bank. Sanderson owns. Mngr | Forrest | 1906 - |
| Curtis, Mary | Estate late Tom. Stbls, smith | Forrest | 1922 -1926 |
| Curtis, Mary | stables, blacksmith, shop | Forrest | 1923 |
| Curtis, Mary | estate of Tom. Stables/smith | Forrest | 1924 |
| Curtis, Mary | blacksmith, stables | Forrest | 1926 |
| Curtis, Tom | blacksmith shop | Forrest | 1917- 1921 |
| Curtis, Tom | Mail contractor, blacksmith shop | Forrest | 1919 |
| Curtis, Tom | mailman. Shop & stables | Forrest | 1920- 1921 |
| Curtis, Tom | mailman.B'smith Shop & stables | Forrest | 1921 |
| Danaher, William | hotel & store (to 1897) | Barramunga | 1889 |
| Danaher, William | hotel | Barramunga | 1892 |
| Dixon, William | bus prem. X out for Clem & Patricia Peskett 11/1956 | Forrest | 1956 |

| Ennis, William | bootmaker. New dwg. 20 ac. Ygh | Forrest | 1890 |
|--------------------|-------------------------------------------------------------------------------|---------|-------|
| Ennis, William | Hotel & C. 2 acres | Forrest | 1891 |
| | | | 10-20 |
| Evans, Ila | bank & dwg | Forrest | 1950 |
| Evans, Ila | dwg, bank, garage/stables (28) | Forrest | 1952 |
| Evans, Ila | dwg, bank | Forrest | 1953 |
| Evans, Ila | dwg, bank, garage/stables (28) | Forrest | 1954 |
| Evans, Ila | bank, shop, dwg, lot. Shop tenant John Jenner, electrician | Forrest | 1962 |
| Evans, Ila, Mrs | bank premises, dwg & shop. | Forrest | 1956 |
| Evans, Ila, Mrs | Shop tenant John Jenner, electrician (10/6/60) | Forrest | 1956 |
| | | | |
| Fletcher, William | hotelier. Owns blacksmith shop, | Forrest | 1912 |
| Fletcher, William | store and land | Forrest | 1912 |
| Fletcher, William | hotel. Volum owns | Forrest | 1912 |
| Fletcher, William | hotel. Volum owns | Forrest | 1913 |
| Fletcher, William | blacksmith (30), store (11.28) | Forrest | 1913 |
| Fletcher, William | blacksmith (30), store (11.28) | Forrest | 1914 |
| Fletcher, William | hotelkeeper has bakery, black smith shop (30), store (11.28). | Forrest | 1915 |
| Fletcher, William | No mention of hotel | Forrest | 1915 |
| Fletcher, William | bakery, store (11.28) | Forrest | 1916 |
| Fletcher, William | storekeeper. Bakery (no lot), | Forrest | 1917 |
| Fletcher, William | store 11.28 | Forrest | 1917 |
| Fletcher, William | bakery, store. Bakery pencilled for Tom Sims? put in as lot 1. Store at 11.28 | Forrest | 1918 |
| Forests Commission | Residence (first mention) | Forrest | 1949 |
| Forests Commission | O.T. John Nugent | Forrest | 1950 |
| Forests Commission | Dwg. William Meadows | Forrest | 1952 |

| Forests Commission | 2 dwgs. Max Boucher and Bill Meadows | Forrest | 1953 |
|-----------------------|----------------------------------------------------------------------------------------------------------------------------------------------------|---------|------------|
| Forests Commission | 2 dwgs | Forrest | 1954 |
| Forests Commission | 2 dwgs | Forrest | 1956 |
| Forests Commission | dwgs. 4. | Forrest | 1962 |
| Forrest Country Store | N & V Greaves to Fell & McAlpin to T & M Coverdale 1988, to P & K Hunt 1989, to T & J Johnston 1993. On 5/2/90 is the P.O. and general store | Forrest | 1983- 1990 |
| Forrest Music Centre | Patricia & Alex Martini | Forrest | 1991 |
| Frizon | shop & dwg (in pencil) | Forrest | 1924 |
| Frizon & Sons | mill, cottage & new dwg | Forrest | 1956 |
| Frizon Sawmill | To Otway Hardwoods 1/90. Build warehouse & factory 11/91. Build storage shed 3/94. Close 2003 | Forrest | 1988 |
| Frizon, Albert | shop | Forrest | 1931 |
| Frizon, Albert | shop & dwg | Forrest | 1932 |
| Frizon, Albert | mill,dwgs. Township. Yaugher | Forrest | 1948 |
| Frizon, Alf | labourer. Shop & cottage | Forrest | 1929 |
| Frizon, Alf | labourer. Shop & dwg | Forrest | 1930 |
| Frizon, Alf | shop & dwg | Forrest | 1933 |
| Frizon, Alf | land,shop, dwg | Forrest | 1934 |
| Frizon, Alf | shop | Forrest | 1935 |
| Frizon, Alf | shop & dwg | Forrest | 1936 |
| Frizon, Alf | shop & dwg | Forrest | 1937 |
| Frizon, Alf | shop | Forrest | 1938 |
| Frizon, Alf | shop | Forrest | 1939 |
| Frizon, Alf | shop & dwg | Forrest | 1940 |
| Frizon, Alf | shop & dwg | Forrest | 1941 |

| Frizon, Alf | shopkeeper | Forrest | 1942 |
|----------------|---------------------------------------------------------------------------------------------------------------------------------------------------------------|------------|------|
| Frizon, Alf | shop & dwg | Forrest | 1943 |
| Frizon, Alf | shopkeeper | Forrest | 1944 |
| Frizon, Alf | shop | Forrest | 1945 |
| Frizon, Alf | shop | Forrest | 1946 |
| Frizon, Alf | Note sold to David K? & T. Park | Forrest | 1947 |
| Frizon, Alf | mill & lots | Forrest | 1949 |
| Frizon, Alfred | shop & dwg | Forrest | 1925 |
| Frizon, Alfred | shop & dwg | Forrest | 1926 |
| Frizon, Alfred | shopkeeper but has mill. No shop | Forrest | 1950 |
| Frizon, Alfred | premises listed | Forrest | 1950 |
| | | | |
| Gibson, Geo | policeman (J. Grant's house?) | Forrest | 1937 |
| Gibson, Geo | policeman (J. Grant's house?) | Forrest | 1939 |
| | | | |
| Glowery, Ed | store. Danaher takes over | Barramunga | 1888 |
| Glowery, T | Garvoc merchant. Selects 324 ac | Barramunga | 1892 |
| Gourley, Eric | butcher in Green's cottage | Forrest | 1928 |
| Gourley, Eric | butcher. Ctge. (Rate Green) | Forrest | 1929 |
| Gourley, Eric | deceased. Butcher shop & dwg Shop O.T. = Doug Ray, dwg = Tom Gregg. Subdivided pt 17 for I.W.C. (15/8/62). Pts 15,16,17 sold to Ernie Armistead 11/2/66 | Forrest | 1962 |
| | | | 1027 |
| Grant, Ada | store & PO. (Haigh X out) | Barramunga | 1937 |
| Grant, Fife | Business premises | Forrest | 1937 |
| Grant, Fife | Orchardist. X out. Transferred | Forrest | 1939 |
| Grant, Fife | Business prem. | Forrest | 1939 |
| Grant, George | Storekeeper. | Forrest | 1939 |

| Grant, Jean Ada | business premises and P.O. | Barramunga | 1938 |
|-----------------|-------------------------------------------------------------------------------------------|------------|------|
| Grant, Jean Ada | Business premises | Barramunga | 1939 |
| Green, Robert | shop 13, bakery 12. | Forrest | 1919 |
| Green, Robert | bake house | Forrest | 1920 |
| Green, Robert | bank premises | Forrest | 1920 |
| Green, Robert | shop 12, 2 dwgs 13, bakery 14 | Forrest | 1921 |
| Green, Robert | bank premises18 | Forrest | 1921 |
| Green, Robert | shop 12, bakery 13, 2 dwgs 14, | Forrest | 1924 |
| Green, Robert | bank 18-19. | Forrest | 1924 |
| Green, Robert | shop and bake house | Forrest | 1929 |
| Green, Robert | bank and land, goods shed | Forrest | 1929 |
| Green, Robert | shop & dwg | Forrest | 1930 |
| Green, Robert | Bank | Forrest | 1930 |
| Green, Robert | grocer. Shop, bank, rail site | Forrest | 1931 |
| Green, Robert | Pencil detail = 2 dwgs, store, | Forrest | 1932 |
| Green, Robert | bakery, outbuildings, bank | Forrest | 1932 |
| Green, Robert | store with dwg attached 11, detatched dwg 12, bakery 13, bnk 14 Dwg rented by F. Grant | Forrest | 1933 |
| Green, Robert | store, dwg | Forrest | 1934 |
| Green, Robert | bakery, outbuildings | Forrest | 1934 |
| Green, Robert | bank | Forrest | 1934 |
| Green, Robert | store, dwg | Forrest | 1937 |
| Green, Robert | bakery, outbuildings | Forrest | 1937 |
| Green, Robert | bank premises | Forrest | 1937 |
| Green, Robert | dwg north of shop | Forrest | 1937 |
| Green, Robert | store, bakery, bank etc | Forrest | 1938 |
| Green, Robert | X out store land or part to Travice Nicholls. | Forrest | 1939 |
| Green, Robert | says store/dwg 11.12, dwg 13, | Forrest | 1940 |
| Green, Robert | bakery 14, bank 28. | Forrest | 1940 |

| Green, Robert | Says Bank is on 28 | Forrest | 1941 |
|-----------------|----------------------------------|------------|------|
| Green, Robert | bank is 28. rest 11,12,13,14,32 | Forrest | 1942 |
| Green, Robert | | Forrest | 1943 |
| Green, Robert | | Forrest | 1944 |
| Green, Robert | X out. Cyril Ambler | Forrest | 1945 |
| Green, Robert | lives in dwg 11, owns dwg 14, | Forrest | 1946 |
| Green, Robert | bank pt 11 (28 X out), garage ? | Forrest | 1946 |
| Green, Robert | Owns dwgs pt 11, 14. Bank pt 11 | Forrest | 1947 |
| Green, Robert | 28 is garage, stables. | Forrest | 1947 |
| Green, Robert | David Pitkethly, baker, buys dwg | Forrest | 1948 |
| Green, Robert | north of shop (14?). Bank pt 11 | Forrest | 1948 |
| Green, Robert | X out. Ida Evans. Dwg & bank | Forrest | 1949 |
| Haigh, Martha | land & dwg | Barramunga | 1931 |
| Haigh, Martha | Postmistress. Bus prem & dwg | Barramunga | 1933 |
| Haigh, Martha | business premises, Post Office | Barramunga | 1934 |
| Haigh, Martha | Post Office, bus prem | Barramunga | 1935 |
| Henderson, John | R. Lewis, Storekeeper | Forrest | 1908 |
| Henderson, John | | Follest | 1900 |
| Hurst, James | blacksmith. Simms site | Forrest | 1928 |
| Hurst, James | blacksmith | Forrest | 1929 |
| Hurst, James | blacksmith. T.Sims owner | Forrest | 1930 |
| Hurst, James | blacksmith. Sims O.T. | Forrest | 1931 |
| Hurst, James | blacksmith shop | Forrest | 1932 |
| Hurst, James | shop & sheds (blacksmith) | Forrest | 1934 |
| Hurst, James | blacksmith. Own Tom Sims | Forrest | 1934 |
| Hurst, James | blacksmith. X out for Tom Sims | Forrest | 1935 |

| Hutchinson, William | bootmaker. Dwg. 1rd 18pch | Forrest | 1908 |
|---------------------|-------------------------------------------------------------------------------------|------------|------|
| Hutchinson, William | bootmaker. Land & dwg | Forrest | 1909 |
| | | | |
| Ireland, Edward | farmer. Owns shop | Forrest | 1919 |
| Ireland, Edward | shop & land | Forrest | 1920 |
| Ireland, Edward | shop | Forrest | 1921 |
| Ireland, Edward | shop | Forrest | 1922 |
| Ireland, Edward | shop | Forrest | 1923 |
| Ireland, Edward | 3 dwgs | Forrest | 1923 |
| Ireland, Edward | shop | Forrest | 1924 |
| Ireland, Edward | shop & land | Forrest | 1925 |
| Ireland, Edward | shop & land | Forrest | 1926 |
| Ireland, Edward | shop | Forrest | 1927 |
| Ireland, Edward | hop farmer & owns 5E-32,37-44 | Forrest | 1933 |
| Ireland, Edward | with 4 cottages rented | Forrest | 1933 |
| Ireland, Edward | hop grower. 277 acres | Forrest | 1938 |
| Ireland, Edwin | shop & land | Forrest | 1912 |
| Ireland, Edwin | Three cottages | Forrest | 1913 |
| Ireland, Edwin | shop | Forrest | 1913 |
| Ireland, Edwin | shop and 3 cottages | Forrest | 1914 |
| Ireland, Edwin | dwgs X 3, shop (lot5) | Forrest | 1917 |
| Ireland, G | farmers,. Owns shop (5), & 3 | Forrest | 1915 |
| Ireland, G | dwgs (36-40) | Forrest | 1915 |
| Jackson, Halmar | engine driver. Grant owner | Forrest | 1930 |
| Jackson, Laurence | X out. Howard Dedman. Mill & bushland, house (pt9) 88 ac plus land & dwg, 315 acres | Barramunga | 1949 |
| Jackson, Laurie | sold to Dedman in 1950 | Barramunga | 1956 |

| Jennings, Eric /Selina | labourer. Dwg & café | Forrest | 1949 |
|------------------------------------------|------------------------------------------------------------|--------------------|------|
| Jennings, Eric | house & café | Forrest | 1950 |
| Jennings, Eric | house and café | Forrest | 1951 |
| Jennings, Eric | house & café. X out for George & Laura Riordan | Forrest | 1953 |
| Jennings, Eric | | Forrest | 1953 |
| Jones & Jones | Ernest & Charles, sawmillers. | Forrest | 1901 |
| Jones & Jones | blacksmith shop | Forrest | 1901 |
| Jones & Jones | mill & blacksmith | Forrest | 1902 |
| Jones, Lloyd | garage prop. Dwg in Rourke's subdiv. Facing Colac Rd. 1957 | Forrest | 1956 |
| Keane, ? | Bakery. 1 rd. Sand owns. X out for George Wills | Forrest | 1908 |
| Leed, Felice & Sam | X out. Charles Winters but note still held by Livingston. | Barramunga | 1946 |
| Leslie, Robert | garage. Tenant for Terry Brady | Forrest | 1928 |
| Lewis, R | Store & dwg | Forrest | 1910 |
| Livingstone | business premises | Barramunga | 1944 |
| Livingstone, J | business premises | Barramunga | 1943 |
| Livingstone, J | X out. Felice & Sam Leed | Barramunga | 1945 |
| Malhoff, Charles | storekeeper. Land & dwg. 20 ac | Forrest | 1891 |
| Malhoff, Charles | farmer (no storekeeper ref).Grang | Forrest | 1892 |
| McDonough William | mashania Carago | Forroat | 1950 |
| McDonough, William McDonough, William | mechanic. Garage Mechanic. dwg & garage | Forrest Forrest | 1950 |
| | | | |

| Muir, Arch | shop. Sanderson owns | Forrest | 1904 |
|-----------------|-----------------------------------------|---------|------|
| Muir, Arch | butcher. Shop, shop & dwg (16) | Forrest | 1905 |
| Muir, Arch | butcher shop | Forrest | 1906 |
| Muir, Arch | butcher. Land. X out. | Forrest | 1911 |
| Muir, Arch | shop & dwg | Forrest | 1912 |
| Muir, Archibald | butcher. | Forrest | 1915 |
| Muir, Archibald | butcher. X out for James Muir | Forrest | 1918 |
| Muir, Archibald | business premises | Forrest | 1946 |
| Muir, Archibald | shop | Forrest | 1947 |
| Muir, Archibald | storekeeper | Forrest | 1948 |
| Muir, Archibald | store | Forrest | 1949 |
| Muir, Archibald | store | Forrest | 1950 |
| Muir, Archibald | shop | Forrest | 1954 |
| Muir, Archibald | store. X out for Geo & Daisy Ward. 1961 | Forrest | 1956 |
| Muir, Ernest | butcher. Shop. Pencil entry | Forrest | 1911 |
| Muir, James | Butcher shop & dwg | Forrest | 1908 |
| Muir, James | butcher. Pencil. Land & dwg | Forrest | 1909 |
| Muir, James | butcher. Shop & dwg | Forrest | 1909 |
| Muir, James | butcher shop | Forrest | 1910 |
| Muir, James | butcher | Forrest | 1919 |
| Muir, James | butcher | Forrest | 1920 |
| Muir, James | butcher shop & dwg | Forrest | 1921 |
| Muir, James | butcher. | Forrest | 1924 |
| Muir, James | butcher | Forrest | 1925 |
| Muir, James | butcher shop & dwg | Forrest | 1929 |
| Muir, James | butcher | Forrest | 1930 |
| Muir, James | butcher | Forrest | 1931 |
| Muir, James | butchershop | Forrest | 1932 |
| Muir, James | butcher | Forrest | 1933 |
| Muir, James | butcher shop & dwg | Forrest | 1934 |

| Muir, James | butcher | Forrest | 1934 |
|------------------|----------------------------------------------------------------------------|------------|------|
| Muir, James | butcher shop & dwg | Forrest | 1937 |
| Muir, James | butcher shop & dwg | Forrest | 1938 |
| Muir, James | butcher shop & dwg | Forrest | 1939 |
| Muir, James | butcher | Forrest | 1940 |
| Muir, James | butcher | Forrest | 1941 |
| Muir, James | butcher | Forrest | 1942 |
| Muir, James | | Forrest | 1943 |
| Muir, James | | Forrest | 1944 |
| Muir, James | butcher | Forrest | 1945 |
| Muir, James | butcher | Forrest | 1946 |
| Muir, James | butcher | Forrest | 1947 |
| Muir, James | butcher | Forrest | 1948 |
| Muir, James | butcher | Forrest | 1949 |
| Muir, James | butcher | Forrest | 1950 |
| Muir, James | butcher | Forrest | 1954 |
| Muir, James | ret'd butcher. Dwg shop on land from C. Frizon = X out for Eric Gourley | Forrest | 1956 |
| Mulgrew, Francis | business premises | Barramunga | 1952 |
| Mulgrew, Francis | bus prem. X out for Gordon & Florence Oakley. 19/2/1954 | Barramunga | 1953 |
| Mulhare, F, Mrs | Restaurateur. Lnd & dwg. 2rds. | Forrest | 1895 |
| Mulhare, Fanny | widow. Land & dwg. 2 acres | Forrest | 1906 |
| Mulhare, Fanny | widow. Land & dwg | Forrest | 1908 |
| Mulhare, Fanny | widow. Land & dwg | Forrest | 1909 |
| Mulhare, Fanny | home duties. Land & dwg | Forrest | 1911 |
| Mulhare, Mrs | Boarding house. 2 acres | Forrest | 1894 |
| Mulhare, Mrs | land & dwg. 2 rds | Forrest | 1896 |
| Mulhare, Mrs | Selector. Land & dwg. 2 roods | Forrest | 1897 |
| Mulhare, Mrs | widow. Land & dwg | Forrest | 1898 |

| Mulhare, Mrs | widow. Land & dwg | Forrest | 1899 |
|----------------------|----------------------------------------------------------------------------------------------------------------------|------------|------|
| | | | |
| Murnane, Michael | business premises. Name X out for Mary Brady | Forrest | 1939 |
| Neale Bros | police station & dwg | Forrest | 1949 |
| Neale, Norm & Val | store & dwg. X out for Tastrol Estates P/L 13/10/1964. O.T. Elizabeth Hands 65-66, William& Lillian Barwood 1967. | Forrest | 1962 |
| | | | |
| Nichols, Nellie | business premises | Forrest | 1942 |
| Nichols, Nellie | | Forrest | 1943 |
| Nichols, Nellie | Geelong West address | Forrest | 1944 |
| Nichols, Nellie | X out. Arch Muir | Forrest | 1945 |
| Nichols, Travis | X out for Nellie Nichols, Glg West | Forrest | 1940 |
| Oakley, Gordon & Flo | bus prem | Barramunga | 1954 |
| O'Neill, Richard | labourer?. Land & dwg. 2 roods | Forrest | 1908 |
| O'Neill, Richard | fruit & confectionary shop | Forrest | 1935 |
| O'Neill, Richard | fruit & confectionary shop | Forrest | 1936 |
| O'Neill, Richard | dwg on | Forrest | 1936 |
| O'Neill, Richard | confectionary shop, dwg | Forrest | 1937 |
| Park, David | shopkeeper | Forrest | 1948 |
| Park, David & Thyra | business premises & dwg | Forrest | 1949 |
| Park, David & Thyra | business premises | Forrest | 1951 |
| Park, David & Thyra | bus prem | Forrest | 1952 |
| Parkinson, H & R | Old store. To G. O'Keefe 2/88 | Barramunga | 1988 |

| Pearse, Fred | contractor | Forrest | 1949 |
|----------------------|-----------------------------------------------------------|---------|------|
| Pearse, Fred | cartage contractor. Garage | Forrest | 1962 |
| | | | |
| | | | |
| Pengilly, William | Store & dwg. Pengilly has AB address as hotel owner there | Forrest | 1908 |
| Pengilly, William | store & dwg | Forrest | 1909 |
| Pengilly, William | store. AB publican. Rented? | Forrest | 1910 |
| Pengilly, William | Owns shop. AB address | Forrest | 1911 |
| Pengilly, William | store & dwg | Forrest | 1912 |
| Pengilly, William | store & dwg | Forrest | 1913 |
| | | | |
| Penman, John | grocer X out. | Forrest | 1945 |
| Penman, Maria | guest house | Forrest | 1935 |
| Penman, Maria | guesthouse | Forrest | 1936 |
| Penman, Maria | guest house | Forrest | 1937 |
| Penman, Mrs | Guest house &dwg | Forrest | 1934 |
| Penman, Mrs | guest house | Forrest | 1934 |
| Penman, Thomas | storeman. In Pengilly house | Forrest | 1901 |
| Penman, Thomas | storekeeper. Pencil | Forrest | 1904 |
| Penman, Thos | storekeeper. Lnd & dwg | Forrest | 1929 |
| Penman, Thos | storekeeper. Land & dwg | Forrest | 1930 |
| Penman, Thos | storekeeper | Forrest | 1931 |
| Penman, Thos | grocer | Forrest | 1933 |
| Penman, Thos | listed as grocer. Land/dwg | Forrest | 1938 |
| Penman, Thos | grocer. | Forrest | 1939 |
| Penman, Tom | store & dwg | Forrest | 1905 |
| Peskett, Clem & Patr | P.O.shop & dwg | Forrest | 1962 |
| Petersen, Jessie | store & dwg. Sanderson owns | Forrest | 1902 |

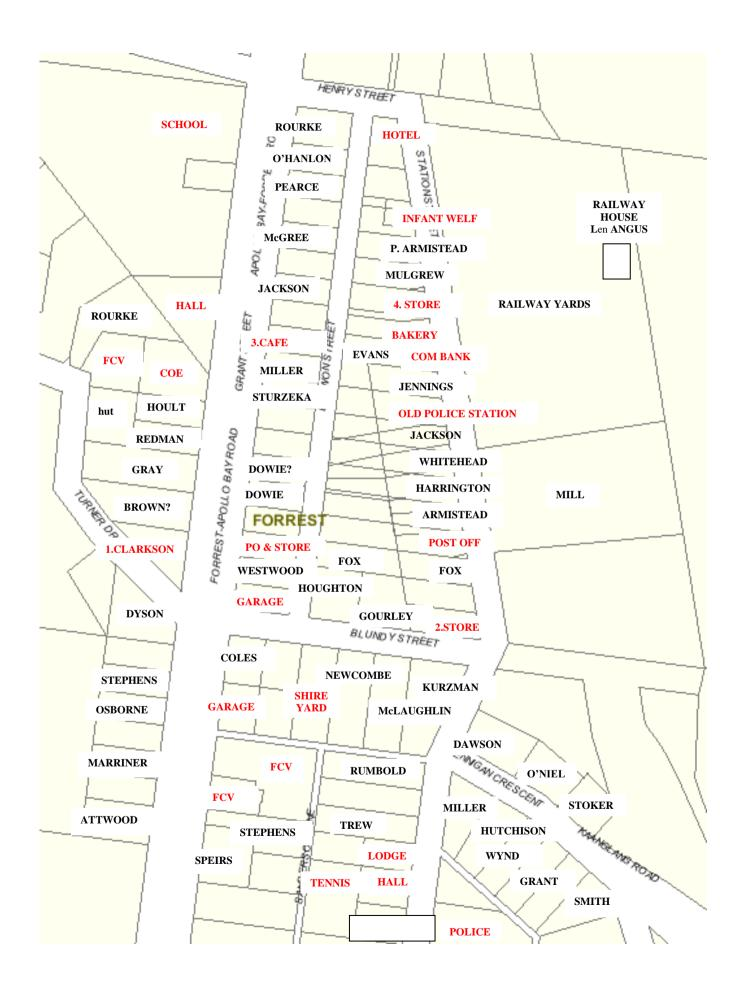
| Petersen, Jessie | store. X out for James Grant | Forrest | 1903 |
|--------------------|----------------------------------------------------------------|------------|------|
| Peterson, ? | storekeeper. Sanderson owns | Forrest | 1901 |
| | | | |
| Pitkethley, David | baker. Dwg & land | Forrest | 1950 |
| Pitkethley, David | bakery | Forrest | 1956 |
| Pitkethly, David | land & dwg | Forrest | 1949 |
| Pitkethly, David | baker. Dwg & land | Forrest | 1952 |
| Pitkethly, David | dwg & bakery | Forrest | 1953 |
| Pitkethly, David | bakery (12), dwg (14) | Forrest | 1954 |
| Pitkethly, David | bakery. New, revalued 1964 and burnt down. Value lot only 1965 | Forrest | 1962 |
| Pitkethly, David | dwg. Tenanted from 1965. Dick Mulgrew to 1967 | Forrest | 1962 |
| | | | |
| Police House | Neale Bros own | Forrest | 1951 |
| Police House | house | Forrest | 1956 |
| Police Station | rented dwg | Forrest | 1936 |
| Police station | Owner Neale Bros | Forrest | 1950 |
| | | | |
| Porteus, Catherine | store & dwg. 182 acres | Barramunga | 1899 |
| Porteus, Catherine | store & dwg. 182 acres | Barramunga | 1900 |
| Porteus, Catherine | store & dwg. 182 acres | Barramunga | 1901 |
| Porteus, Catherine | store. 182 acres. X out store | Barramunga | 1902 |
| Radigan, John | blacksmith shop & dwg | Forrest | 1901 |
| Riordan, George | dwg & café | Forrest | 1954 |
| | | | |
| Sanderson, | store and bank premises | Forrest | 1916 |
| Sanderson, Alex | bus prem & dwg. Pencil | Forrest | 1898 |

| Sanderson, Alex | Land & dwg | Forrest | 1899 |
|---------------------|----------------------------------|---------|------|
| Sanderson, Alex | bus prem & dwg | Forrest | 1901 |
| Sanderson, Alex | bus prem | Forrest | 1902 |
| Sanderson, Alex | bus prem & dwg. 1 acre | Forrest | 1903 |
| Sanderson, Alex | store & dwg. 1 acre | Forrest | 1904 |
| Sanderson, Alex | store & dwg. 1 acre | Forrest | 1905 |
| Sanderson, Alex | Store & dwg | Forrest | 1906 |
| Sanderson, Alex | Estate of. Bank premises | Forrest | 1909 |
| Sanderson, Alex | bank premises | Forrest | 1915 |
| Sanderson, E | store and bank. Lots 20-27 | Forrest | 1911 |
| Sanderson, E | store & dwg, bank premises | Forrest | 1912 |
| Sanderson, E | store & dwg and bank premises | Forrest | 1913 |
| Sanderson, E | store, bank | Forrest | 1914 |
| Sanderson, E | store & dwg | Forrest | 1915 |
| Sanderson, E | store, bank. No bakery | Forrest | 1917 |
| Sanderson, E | store | Forrest | 1918 |
| Sanderson, E | bank. X out for Mrs J. Archibald | Forrest | 1918 |
| Sanderson, E, Mrs | store & dwg. | Forrest | 1908 |
| Sanderson, E, Mrs | land & dwg X 3. All I rood | Forrest | 1908 |
| Sanderson, E, Mrs | store & dwg | Forrest | 1909 |
| Sanderson, George | labourer. Dwg. 3 roods | Forrest | 1908 |
| Sanderson, George | land & dwg | Forrest | 1909 |
| Sanderson, M (Miss) | police stn & res (Jas Garner?) | Forrest | 1943 |
| Sanderson, M (Miss) | police stn & res (Dave Bremner) | Forrest | 1944 |
| Sanderson, M (Miss) | police stn & res. | Forrest | 1947 |
| Shannahan, Nicholas | bakery & dwg. Sand owns. 1 rd | Forrest | 1905 |

| Shannahan, Nicholas | bakery & dwg. Sand owns. 1 rd | Forrest | 1906 |
|---------------------|----------------------------------------------------------------|------------|------|
| | | | |
| Shepherd, Frank | business premises, 2 ac-3rds | Barramunga | 1940 |
| Shepherd, Frank | business premises | Barramunga | 1941 |
| Shepherd, Frank | X out for J. Livingstone | Barramunga | 1942 |
| Simmons, George | land, hotel etc | Barramunga | 1898 |
| Simmons, George | hotel & store | Barramunga | 1899 |
| Simmons, George | land, store, hotel | Barramunga | 1900 |
| Simmons, George | hotel & store | Barramunga | 1900 |
| Simmons, George | hotel & store | Barramunga | 1901 |
| Simmons, George | hotel & store | Barramunga | 1902 |
| Simmons, George | hotel | Barramunga | 1903 |
| Simmons, George | hotel & store | Barramunga | 1903 |
| Simmons, George | hotel | Barramunga | 1909 |
| Simmons, George | hotel | Barramunga | 1914 |
| Simmons, George | hotelkeeper. Selection & dwg | Barramunga | 1916 |
| Simmons, George | hotel | Barramunga | 1916 |
| Simmons, Perc | hotel, store. 3 acres | Barramunga | 1919 |
| Simmons, Perc | X out | Barramunga | 1949 |
| Simms, Tom | blacksmith shop | Forrest | 1927 |
| Sims | blacksmith. Sims O.T. Hurst's | Forrest | 1931 |
| Sims, Tom | store, land & dwg. 2 rds | Forrest | 1922 |
| Sims, Tom | blacksmith shop | Forrest | 1924 |
| Sims, Tom | blacksmith shop. 2 roods | Forrest | 1925 |
| Sims, Tom | blacksmith shop | Forrest | 1926 |
| Sims, Tom | shop, sheds, dwg. Motor service | Forrest | 1936 |
| Sims, Tom | motor driver. AB address. Black- smith shop X out for land/dwg | Forrest | 1937 |

| Spice, Tom | blacksmith shop | Forrest | 1903 |
|---------------------------------------|------------------------------------------------------------|--------------------------|------|
| Spice, Tom | blacksmith shop | Forrest | 1904 |
| Spice, Tom | blacksmith shop. 1 rd | Forrest | 1905 |
| Spice, Tom | blacksmith shop | Forrest | 1906 |
| Spice, Tom | blacksmith. Land & dwg. 213 ac | Forrest | 1908 |
| Spice, Tom | blacksmith. Shop & land | Forrest | 1909 |
| Spice, Tom | blacksmith | Forrest | 1910 |
| Spice, Tom | shop & land. X out for E. Ireland | Forrest | 1911 |
| Sprigg, Fred | butcher. Rents a Sanderson dwg | Forrest | 1902 |
| Sprigg, Fred | butcher shop. X out for Arch Muir | Forrest | 1903 |
| Spurrell, Lillian | bus prem. X out for Francis Mulgrew. Sale 21/3/1952 | Barramunga | 1951 |
| Standfield, William | hotelkeeper (to 1898) | Barramunga | 1897 |
| Stanford, Albert | mail contractor. (in last year). | Forrest | 1906 |
| Stephenson, Hec | shop (spelling corrected) | Forrest | 1953 |
| Stephenson, Hec | shop. X out for Martin & Joan Vooke & Doris Benson. 3/2/55 | Forrest | 1954 |
| Stevenson, Hec | shop | Forrest | 1951 |
| Stevenson, Hec | shop | Forrest | 1952 |
| Telford, Robert | hotel keeper. Pencil. Owner | Borromungo | 1926 |
| Telford, Robert | hotel | Barramunga | 1920 |
| Telford, Robert | hotel keeper. House & land entry | Barramunga Barramunga | 1929 |
| · · · · · · · · · · · · · · · · · · · | , , , , , , , , , , , , , , , , , , , , | · · · | 1929 |
| Telford, Robert | hotel. Notesee Martha Haigh | Barramunga | 1950 |
| Ure, Arthur | FCV Officer (first mention?) | Forrest | 1933 |

| Voake, Martin | shop, garage & dwg. X out for Louis & Vida Bray (1960) | Forrest | 1956 |
|---------------------|----------------------------------------------------------------------------------|------------|------|
| Walker, Alex & Ruth | shop & P.O. (to 1967) | Barramunga | 1962 |
| Walker, Alex & Ruth | bus prem. to 1967 | Barramunga | 1962 |
| Ward, Geo & Daisy | shop. To Gerhard Hannemann 19/10/1962. To Ronald & Dorothe Moroney 18/11/1964 | Forrest | 1962 |
| Wells, George | bakery. Sanderson owns. | Forrest | 1909 |
| Wells, George | bakery. Sanderson owns. | Forrest | 1910 |
| Wells, George | bakery. Sanderson owns | Forrest | 1911 |
| Wells, George | bakery. Sanderson owns | Forrest | 1912 |
| Wells, George | bakery. Sanderson owns | Forrest | 1913 |
| Wells, George | bakery. Sanderson owns. X out for T. Fletcher as baker | Forrest | 1914 |
| Whelan, Annie | business premises | Forrest | 1947 |
| Whelan, Annie | X out. Hec Stephenson (shop) | Forrest | 1949 |
| Whitehead, Frank | carrier | Forrest | 1937 |
| Winders, Charlotte | business premises | Barramunga | 1947 |
| Winders, Charlotte | business premises | Barramunga | 1948 |
| Winders, Charlotte | X out. Lillian Spurrell. Shop PO | Barramunga | 1949 |



| Street | Number | Type of | Owner/Occupier | date | Notes |] |
|--------------|--------|------------|---------------------|--------------|--------------------|-----------|
| | | | | | | 1 |
| Grant Street | 1 | Blacksmith | Jones, Ernest and (| 1901 | | |
| Grant Street | 1 | Blacksmith | Spice, Tom | 1903 to 1911 | | |
| Grant Street | 1 | Blacksmith | Mulhare, Bill | | | |
| Grant Street | 1 | Blacksmith | Wright, Jim | | | |
| Grant Street | 1 | Blacksmith | Eales, Tom | | | 1 |
| Grant Street | 1 | Blacksmith | Black, James | | | |
| Grant Street | 1 | Blacksmith | Curtis, Tom | | Blacksmith and | 1 |
| Grant Street | 1 | Blacksmith | Sims, Tom | | | 1 |
| Grant Street | 1 | Blacksmith | Hurst, Jim | 1928 to 1935 | Blacksmith shed | 1 |
| Grant Street | 1 | House | Rourke, Norman a | ? | House built on | 1 |
| Grant Street | 1 | Medical | Sarkis, Ray - Docto | 1996 to date | | 1 |
| | | | | | | |
| Grant Street | 3 | House | Tea Tree Cottage | | |] |
| | | | | | | 1 |
| Grant Street | 5 | House | O'Neil, Dick | | | 1 |
| Grant Street | 5 | House | Arden | | |] |
| Grant Street | 5 | House | O'Hanlon | | |] |
| Grant Street | | | | | | |
| Grant Street | 7 | House | Penman, Jack | | | |
| Grant Street | 7 | House | Pearce, Fred and G | 1949 to 1962 | | 1 |
| Grant Street | 7 | House | Tarrant, Tom | | | 1 |
| Grant Street | 7 | House | Mawson, Ray and | Sue | | 1 |
| | | | | | | |
| Grant Street | 9 | House | New House | | | 1 |
| | | | | | | |
| Grant Street | 11 | House | Curtis, Fred and Da | phne | | 1 |
| Grant Street | 11 | House | Sanderson, Harry | | | 1 |
| | | | | | | 1 |
| Grant Street | 13 | House | Jackson, H | | | 1 |
| Grant Street | 13 | House | Keating | | | 1 |
| | | | | | | |
| Grant Street | 15 | House | McGree | | | 1 |
| Grant Street | 15 | House | Curtis, Tom | | | 1 |
| | | | | | | |
| Grant Street | 17 | Land | Ireland, Bert | | Vacant land | 1 |
| Grant Street | 17 | House | Robinson, Bob | | | 1 |
| Grant Street | 17 | House | Jennings, Hec and | May | | 1 |
| Grant Street | 17 | Café | Jennings, Hec and | 1945 to 1953 | Café and dwelling |] |
| Grant Street | 17 | Café | Riordan, George a | 1953 to | Café and dwelling. | Burnt dov |
| | | | | | | 1 |
| Grant Street | 19 | House | Sanderson | | | 1 |
| Grant Street | 19 | House | Miller, Bob | | | 1 |
| Grant Street | | | | | | 1 |
| Grant Street | 21 | ?? | ????? | | | 1 |
| | | | | | | 1 |

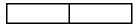
| Grant Street | 23 | House | Sanderson, Alex | | |
|------------------------------|----|------------------------|------------------------------|--------------|----------------------------------|
| Grant Street | 23 | House | Black, Bill and Dori | ۱ ۲ | |
| Grant Street | 23 | House | Stephens, Jockey | 5 | |
| Grant Street | 23 | House | Tebble, Boxer Harry and Vera | | |
| Grant Street | 23 | House | Sturzaker?????? | | |
| Grant Street | 23 | nouse | | | |
| Grant Street | 25 | ?? | ????? | | |
| Grant Street | 23 | •• | | | |
| Grant Street | 27 | Bush Nursing Centre | Dowie, Pollie - Nurse and | 1937 to 1966 | Dwelling and consulting rooms. |
| Grant Street | 27 | Former Bush Nursing | Dowie, Alec and Pollie | 1966 to ?? | Dowies remained living in the |
| Current Stars at | 20 | 22222 | 22222 | | |
| Grant Street | 29 | ????? | ????? | | |
| Grant Street Grant Street | 24 | House | | | |
| Grant Street | 31 | House | New House, Hallifa | | |
| Grant Street | 22 | Butcher Shop | Muir Jamos | 1956 | |
| Grant Street | 33 | Butcher Shop | | 1956 | |
| Grant Street | 33 | Butcher Shop | | 1957 | |
| Grant Street | 33 | | McDowell | 1900: | |
| Grant Street | 33 | | Fox, Marj & Evans, | Lorraino | |
| Grant Street | 33 | Fish and chip | Greaves, N & V | Lonaine | |
| Grant Street | | General | Fell, Jim and | | |
| Grant Street | 33 | store, Post | McAlpin, Rose | 1988 to date | |
| Grant Street | 33 | General | Fell, Jim and McAl | ??? to date | |
| Grant Street | | General | | | |
| Grant Street | | | | | Moved here from |
| Grant Street | 35 | House | Penman, Thomas and Maria | 1936 to 1947 | Station Street. House was two |
| Grant Street | 35 | House | Westwood, Gil | | |
| Grant Street | 35 | House | Love, Stan | | |
| Grant Street | | | | | |
| Grant Street | 37 | Otway | Pearse, Fred | 1949? | Otway Motors Gar |
| Grant Street | 37 | Garage and | McDonough, Willia | 1950 to 1956 | |
| Grant Street | 37 | Garage and Dwelling | Milverton, Tom | 1957 to 1965 | Milverton drowned in |
| Grant Street | 37 | Garage and | Beattie, Graham a | nd Lena | |
| Grant Street | 37 | Shed and | Whitehead, Frank | | |
| Grant Street | 37 | ??? | Marriner, John | | |
| Grant Street | | | | | |
| Grant Street | | House | Coles | | |
| Grant Street | | | | | |
| Grant Street | | House | Jones | | Garage |
| Grant Street | | | | | |
| Grant Street | | Forests | Forest Officer in | | Forests |
| | | Commisison | Charge - as below | | Commission |

| Grant StreetForestsNewlon, Tom1909 to 1918Grant StreetForestsMaguire, Tom1918 to 1929Grant StreetForestsUre, Arthur1929 to 1936Grant StreetForestsIrvine, J1936 to ???Grant StreetForestsNugent, John??? to 1950Grant StreetForestsMeadows, William1951 to 1955Grant StreetForestsPollard, Geoff1955Grant StreetForestsMiddleton???Grant StreetForestsO'Kane, K1959 to 1966Grant StreetForestsHandmer, R1966 to ??Grant StreetForestsTolsher, Alan1973 there | |
|--------------------------------------------------------------------------------------------------------------------------------------------------------------------------------------------------------------------------------------------------------------------------------------------------------------------------------------------------------------------------------------------------------------------------------------------------------------|-------|
| Grant StreetForestsUre, Arthur1929 to 1936Grant StreetForestsIrvine, J1936 to ???Grant StreetForestsNugent, John??? to 1950Grant StreetForestsMeadows, William1951 to 1955Grant StreetForestsPollard, Geoff1955Grant StreetForestsMiddleton???Grant StreetForestsO'Kane, K1959 to 1966Grant StreetForestsHandmer, R1966 to ?? | |
| Grant StreetForestsIrvine, J1936 to ???Grant StreetForestsNugent, John??? to 1950Grant StreetForestsMeadows, William1951 to 1955Grant StreetForestsPollard, Geoff1955Grant StreetForestsMiddleton???Grant StreetForestsO'Kane, K1959 to 1966Grant StreetForestsHandmer, R1966 to ?? | |
| Grant StreetForestsNugent, John??? to 1950Grant StreetForestsMeadows, William1951 to 1955Grant StreetForestsPollard, Geoff1955Grant StreetForestsMiddleton???Grant StreetForestsO'Kane, K1959 to 1966Grant StreetForestsHandmer, R1966 to ?? | |
| Grant StreetForestsMeadows, William1951 to 1955Grant StreetForestsPollard, Geoff1955Grant StreetForestsMiddleton???Grant StreetForestsO'Kane, K1959 to 1966Grant StreetForestsHandmer, R1966 to ?? | |
| Grant StreetForestsPollard, Geoff1955Grant StreetForestsMiddleton???Grant StreetForestsO'Kane, K1959 to 1966Grant StreetForestsHandmer, R1966 to ?? | |
| Grant StreetForestsMiddleton???Grant StreetForestsO'Kane, K1959 to 1966Grant StreetForestsHandmer, R1966 to ?? | |
| Grant StreetForestsO'Kane, K1959 to 1966Grant StreetForestsHandmer, R1966 to ?? | |
| Grant Street Forests Handmer, R 1966 to ?? | |
| | |
| Grant Street Ecrosts ITalshar 1072 there Now office | |
| | |
| Grant Street Forests Stone ??? | |
| Grant Street Forests McDougall ??? | |
| Grant Street | |
| Grant Street House Whelan | |
| Grant Street House Marriner | |
| Grant Street House Hope? | |
| Grant Street House Stephens | |
| Grant Street | |
| Grant Street House Dyson, Eileen | |
| Grant Street | |
| Grant Street Land Vacant | |
| Grant Street | |
| Grant Street House Stephens, Ivan | |
| Grant Street House Rourke, Alan and Joy | |
| Grant Street | |
| Grant Street House Osborne | |
| Grant Street Grant Street | |
| | |
| Grant Street Land Vacant | |
| Grant Street | |
| Grant Street Land Vacant | |
| Grant Street | |
| Grant Street House Marriner | |
| | |
| Grant Street East Side East side of East side of street | |
| | |
| Grant Street East Side House Attwood | |
| | |
| Grant Street East Side House Marriner | |
| | |
| Grant Street East Side House Osborne | |
| | |
| Grant Street East Side House Stephens | |
| | |
| Grant Street East Side 26 Garage Brady, Terry and N 1928 to 1945 | |
| Grant Street East Side 26 Garage Leslie, Bob Leased from E | Bradv |

| Grant Street East Side 26 General Store Whelan, Annie 1947 to 1949 Grant Street East Side 26 General Store Stevenson, He: 1949 to 1555 Grant Street East Side 26 General Store Bray, Louis and Vid 1960 to 1953 Grant Street East Side 26 General Store Garkson, Keith an 1963 Grant Street East Side 26 General Store Garkson, Keith an 1963 Grant Street East Side 26 General Store Garkson, Keith an 1963 Grant Street East Side 26 General Store Bonety, Bill Grant Street East Side 26 General Store Bonety, Bill Grant Street East Side 26 General Store Penety, Bill Grant Street East Side 26 General Store Vacant, P37 to 1983 Grant Street East Side 26 General Store Vacant, P37 to 2009 Grant Street East Side 26 General Store Vacant, P37 to 2009 Grant Street East Side 26 General Store Vacant, P37 to 2009 Grant Street East Side 26 General Store Vacant, P37 to 2009 Grant Street East Side 24 House Whelan, Maurice 7 to 1957 Grant Street East Side 24 House Whelan, Maurice 7 to 1957 Grant Street East Side 24 House Whelan, Maurice 7 to 1957 Grant Street East Side 24 House Whelan, Maurice 7 to 1957 Grant Street East Side 26 Gueeral Mouse Gray Grant Street East Side 20 House Werrett, William al 1970 to 1979 Grant Street East Side Guees House Gray Grant Street East Side Guees House Gray 1933 to 1970 House built Grant Street East Side Guees House Guees, Gary 7 Grant Street East Side Guees House Guees, Gary 7 Grant Street East Side Guees House Guees, Gary 7 Grant Street East Side 20 Church 77 ? 7 Grant Street East Side 20 Church Rockett, William 1933 to 1920 House built Grant Street East Side 20 Church Rockett, William 1948 to 1949 Grant Street East Side 20 Church Rockett, William 1948 to 1949 Grant Street East Side 20 Church Kellam, Fred 1949 to 1951 Grant Street East Side 20 Church Motenan, John 1923 Grant Street East Side 20 Church Motenan, John 1953 Grant Street East Side 20 Church | | | | | | | l |
|----------------------------------------------------------------------------------------------------------------------------------------------------------------------------------------------------------------------------------------------------------------------------------------------------------------------------------------------------------------------------------------------------------------------------------------------------------------------------------------------------------------------------------------------------------------------------------------------------------------------------------------------------------------------------------------------------------------------------------------------------------------------------------------------------------------------------------------------------------------------------------------------------------------------------------------------------------------------------------------------------------------------------------------------------------------------------------------------------------------------------------------------------------------------------------------------------------------------------------------------------------------------------------------------------------------------------------------------------------------------------------------------------------------------------------------------------------------------------------------------------------------------------------------------------------------------------------------------------------------------------------------------------------------------------------------------------------------------------------------------------------------------------------------------------------------------------------------------------------------------------------------------------------------------------------------------------------------------------------------------------------------------------------------------------------------------------------------------------------------------------------------------------------------------------------------------------------------------------------------|------------------------|----|---------------|----------------------|----------------|----------------------|-------------|
| Grant Street East Side 26 General Store Voake, Martin & Je 1955 to 1960 Grant Street East Side 26 General Store Bray, Louis and Vid 1960 to 1963 Grant Street East Side 26 General Store Gould, Les 1963 Grant Street East Side 26 General Store Gould, Les 1963 Grant Street East Side 26 General Store Gould, Les 1983 Grant Street East Side 26 General Store Grant Street East Side 26 General Store Post Office business moved ht Grant Street East Side 26 General Store Fell, Jim and McAl 1983 to 1988 to ?? Post Office business moved ht Grant Street East Side 26 General Store Vacatat ??? to 1983 Office relocated to other Grant Street East Side 26 General Store Vacatat ??? to 2009 Grant Street East Side 24 House Whitehead, Don and Jean Grant Street East Side 24 House Whitehead, Don and Jean Grant Street East Side 4 House Grant Street East Side General Kore Yacata ??? to 2009 Grant Street East Side Grant Street East Side < | Grant Street East Side | 26 | | | 1947 to 1949 | | |
| Grant Street East Side 26 General Store Bray, Louis and Vic 1960 to 1963 Grant Street East Side 26 General Store Clarkson, Keith an 1963 Grant Street East Side 26 General Store Little, Joe and Mary | | | | | | | |
| Grant Street East Side 26 General Store Clarkson, Keith an 1963 Grant Street East Side 26 General Store Gould, Les Image: Construct | | | | | | | |
| Grant Street East Side 26 General Store Guild, Les Image: Control Store General Store Control Stor | | | | | | | |
| Grant Street East Side 26 General Store Bennett, Bill Image: Street East Side 26 General Store Bennett, Bill Image: Street East Side 26 General Store Fell, Jim and McAl 1983 to 1988 Post Office business moved he Grant Street East Side 26 General Store Fell, Jim and McAl 1983 to 1988 Post Office business moved he Grant Street East Side 26 General Store Fell, Jim and McAl 1983 to 1988 Post Office relocated to other Grant Street East Side 26 General Store Vacant ??? to 2009 Grant Street East Side 26 Berearl Store Vacant ??? to 2009 Grant Street East Side 24 House Whelan, Maurice ? to 1957 Grant Street East Side 24 House Whelan, Maurice ? to 1957 Grant Street East Side 24 House Whelan, Maurice ? to 1957 Grant Street East Side 4 House Grant Street East Side 4 House Grant Street East Side 4 House Grant Street East Side 4 Grant Street East Side 4 Grant Street East Side 4 Grant Street East Side Grant Street East Side 4 Grant Street East Side 4 Grant Street East Side 4 Grant Street East Side Guest House | | | | | 1963 | | |
| Grant Street East Side 26 General Store Bennett, Bill Image: Street East Side 26 General Store General Store Fell, Jim and McAlt 1983 to 1988 Post Office business moved he Grant Street East Side 26 General Store Fell, Jim and McAlt 1983 to 1988 Post Office relocated to other Grant Street East Side 26 General Store Hunt, Peter & Johnstone, Janelle Grant Street East Side 26 General Store Vacant ??? to 2009 Grant Street East Side 26 General Store Vacant ??? to 2009 Grant Street East Side 24 House Brown, Jack 1950s Grant Street East Side 24 House Whitehead, Don and Jean Grant Street East Side 14 Grant Street East Side 24 House Redman Grant Street East Side 14 Grant Street East Side House Redman Forrest Country Guest House Grant Street East Side 1000000000000000000000000000000000000 | | 26 | | | | | |
| Grant Street East Side 26 General Store General Store Fell, Jim and McAI 1983 to 1988 Post Office business moved he Grant Street East Side 26 General Store Fell, Jim and McAI 1988 to 72 Post Office business moved he Grant Street East Side 26 General Store Hunt, Peter & Johnstone, Janelle Grant Street East Side 26 General Store Hunt, Peter & Johnstone, Janelle Grant Street East Side 26 General Store Vacant ??? to 2009 Grant Street East Side 26 Brewery and Bradshaw, Matt ar 2010 to date Grant Street East Side 24 House Brown, Jack 1950s Grant Street East Side 24 House Whelan, Maurice 2 10 1057 Grant Street East Side 14 House Gray Image: Street East Side Image: Street East Side Grant Street East Side House Redman Image: Street East Side House Forrest Country Guest House. Grant Street East Side Guest House Werett, William al 1970 to 1979 Forrest Country Guest House. Grant Street East Side Guest House Guest House Forrest Country Guest House. </td <td>Grant Street East Side</td> <td>26</td> <td></td> <td></td> <td>У</td> <td></td> <td></td> | Grant Street East Side | 26 | | | У | | |
| Grant Street East Side 26 General Store Fell, Jim and McAl, 1983 to 1988 Post Office business moved he Grant Street East Side 26 General Store Hunt, Peter & Johnstone, Janelle Grant Street East Side 26 General Store Vacant ??? to 2009 Grant Street East Side 26 Berewery and Bradshaw, Matt ar 2010 to date Grant Street East Side 24 House Whelan, Maurice ? to 1957 Grant Street East Side 24 House Whelan, Maurice ? to 1957 Grant Street East Side 24 House Whitehead, Don and Jean Grant Street East Side House Redman | Grant Street East Side | 26 | | | | | |
| Grant Street East Side 26 General Store Coverdale, T 1988 to ?? Post Office relocated to other Grant Street East Side 26 General Store Hunt, Peter & Johnstone, Janelle Grant Street East Side 26 General Store Yacant ??? to 2009 Grant Street East Side 26 Brewery and Bradshaw, Matt ar 2010 to date Grant Street East Side 24 House Brown, Jack 1950s Grant Street East Side 24 House Whelan, Maurice ? ? to 1957 Grant Street East Side 24 House Gray | Grant Street East Side | 26 | General Store | Greaves, N & V | ? to 1983 | | |
| Grant Street East Side 26 General Store Hunt, Peter & Johnstone, Janelle Grant Street East Side 26 General Store Yacant ??? to 2009 Grant Street East Side 26 Brewery and Bradshaw, Matt ar 2010 to date Grant Street East Side 24 House Brown, Jack 1950s Grant Street East Side 24 House Whelan, Maurice ? to 1957 Grant Street East Side 24 House Whitehead, Don and Jean Image: Street East Side Grant Street East Side House Gray Image: Street East Side Image: Street East Side Grant Street East Side House Redman Image: Street East Side Image: Street East Side Image: Street East Side Grant Street East Side House Brown, Adrian and Thea Forrest Country Guest House. Grant Street East Side Guest House Brown, Adrian and Thea Forrest Country Guest House. Grant Street East Side 20 Church Whitworth, W 1909 Lay Reader Grant Street East Side 20 Church Forrest Country Guest House. Grant Street East Side 20 Church <td>Grant Street East Side</td> <td>26</td> <td>General Store</td> <td>Fell, Jim and McAl</td> <td>1983 to 1988</td> <td>Post Office busines</td> <td>s moved he</td> | Grant Street East Side | 26 | General Store | Fell, Jim and McAl | 1983 to 1988 | Post Office busines | s moved he |
| Grant Street East Side 26 General Store Vacant ??? to 2009 Grant Street East Side 26 Brewery and Bradshaw, Matt ar 2010 to date Grant Street East Side 24 House Brown, Jack 1950s Grant Street East Side 24 House Whelan, Maurice ar ? to 1957 Grant Street East Side 24 House Whitehead, Don and Jean Image: Construct Street East Side Grant Street East Side 24 House Gray Image: Construct Street East Side Grant Street East Side House Redman Image: Construct Street East Side Image: Construct Street East Side Grant Street East Side House Redman Image: Construct Street East Side Guest House Forrest Country Guest House. Grant Street East Side Guest House Owens, Gary Forrest Country Guest House. Grant Street East Side 20 Church Yitworth, W 1909 Lay Reader Grant Street East Side 20 Church Procest Proces | Grant Street East Side | 26 | General Store | Coverdale, T | 1988 to ?? | Post Office relocate | ed to other |
| Grant Street East Side 26 Brewery and Bradshaw, Matt ar 2010 to date Grant Street East Side 24 House Brown, Jack 1950s Grant Street East Side 24 House Whelan, Maurice ? to 1957 Grant Street East Side 24 House Whitehead, Don and Jean Grant Street East Side 24 House Gray Grant Street East Side House Gray Image: Comparison of the street East Side Grant Street East Side House Redman Image: Comparison of the street East Side House Grant Street East Side House Brown, Adrian and Thea Forrest Country Guest House. Grant Street East Side Guest House Brown, Adrian and Thea Forrest Country Guest House. Grant Street East Side Guest House Brown, Adrian and Thea Forrest Country Guest House. Grant Street East Side 20 Church Whitworth, W 1909 Lay Reader Grant Street East Side 20 Church Forr, Tom 1924 to 1928 Lay Preacher Grant Street East Side 20 Church Forrest Lay Preacher Gr | Grant Street East Side | 26 | General Store | Hunt, Peter & Johr | stone, Janelle | | |
| Grant Street East Side24HouseBrown, Jack1950sGrant Street East Side24HouseWhelan, Maurice ?? to 1957Grant Street East Side24HouseWhitehead, Don and JeanGrant Street East Side24HouseGrayGrant Street East SideHouseGrayImage: Street East SideGrant Street East SideHouseRedmanImage: Street East SideGrant Street East SideHouseRedmanImage: Street East SideGrant Street East SideHouseWerrett, William a1970 to 1979Grant Street East SideGuest HouseBrown, Adrian and TheaForrest Country Guest House.Grant Street East SideGuest HouseOwens, GaryForrest Country Guest House.Grant Street East SideGuest HouseOwens, GaryForrest Country Guest House.Grant Street East Side20Church????Grant Street East Side20ChurchPrest PareacherGrant Street East Side20ChurchPrest PareacherGrant Street East Side20ChurchPrest PareacherGrant Street East Side20ChurchRockett, William1948 to 1949Grant Street East Side20ChurchNetleman, John1953Grant Street East Side20ChurchMoltennan, John1953Grant Street East Side20ChurchMoltennan, John1953Grant Street East Side20ChurchMoltennan, John1953G | Grant Street East Side | 26 | General Store | Vacant | ??? to 2009 | | |
| Grant Street East Side 24 House Whelan, Maurice ? to 1957 Grant Street East Side 24 House Whitehead, Don and Jean Grant Street East Side House Gray Image: Construct Street East Side Grant Street East Side House Redman Image: Construct Street East Side Grant Street East Side House Redman Image: Construct Street East Side Grant Street East Side House Werrett, William a 1970 to 1979 Grant Street East Side Guest House Brown, Adrian and Thea Forrest Country Guest House. Grant Street East Side Guest House Owers, Gary Forrest Country Guest House. Grant Street East Side Guest House Owers, Gary Forrest Country Guest House. Grant Street East Side Courch Whitworth, W 1909 Lay Reader Grant Street East Side 20 Church Ford, Tom 1924 to 1928 Lay Preacher Grant Street East Side 20 Church Rockett, William 1948 to 1949 Grant Street East Side 20 Church Rockett, William 1948 to 1949 Grant Street East Side 20 Church < | Grant Street East Side | 26 | Brewery and | Bradshaw, Matt ar | 2010 to date | | |
| Grant Street East Side 24 House Whelan, Maurice ? to 1957 Grant Street East Side 24 House Whitehead, Don and Jean Grant Street East Side House Gray Image: Construct Street East Side Grant Street East Side House Redman Image: Construct Street East Side Grant Street East Side House Redman Image: Construct Street East Side Grant Street East Side House Werrett, William a 1970 to 1979 Grant Street East Side Guest House Brown, Adrian and Thea Forrest Country Guest House. Grant Street East Side Guest House Owers, Gary Forrest Country Guest House. Grant Street East Side Guest House Owers, Gary Forrest Country Guest House. Grant Street East Side Courch Whitworth, W 1909 Lay Reader Grant Street East Side 20 Church Ford, Tom 1924 to 1928 Lay Preacher Grant Street East Side 20 Church Rockett, William 1948 to 1949 Grant Street East Side 20 Church Rockett, William 1948 to 1949 Grant Street East Side 20 Church < | | | | | | | |
| Grant Street East Side 24 House Whitehead, Don and Jean Grant Street East Side House Gray Image: Construct Street East Side Grant Street East Side House Redman Image: Construct Street East Side Image: Construct Street East Side Grant Street East Side House House Redman Image: Construct Street East Side Grant Street East Side House Werrett, William a 1970 to 1979 Forrest Country Guest House. Grant Street East Side Guest House Dwens, Gary Forrest Country Guest House. Grant Street East Side Guest House Dwens, Gary Forrest Country Guest House. Grant Street East Side Guest House Dwens, Gary Forrest Country Guest House. Grant Street East Side 20 Church Redman Grant Street East Side 20 Church Preacher Grant Street East Side 20 Church Forrest Image: Preacher Grant Street East Side 20 Church Ford, Tom 1924 to 1928 Image: Preacher Grant Street East Side 20 Church Rockett, William 1948 to 1949 Image: Preacher | Grant Street East Side | 24 | House | Brown, Jack | 1950s | | |
| Grant Street East Side House Gray Image: Construct Street East Side House Gray Grant Street East Side House Redman Image: Construct Street East Side House Headman Grant Street East Side House Hoult, Oliver John 1933 to 1970 House built Grant Street East Side House Werrett, William a 1970 to 1979 Grant Street East Side Guest House Brown, Adrian and Thea Forrest Country Guest House. Grant Street East Side Guest House Owens, Gary Forrest Country Guest House. Grant Street East Side Guest House Owens, Gary Forrest Country Guest House. Grant Street East Side 20 Church Whitworth, W 1909 Grant Street East Side 20 Church ?? ?? Grant Street East Side 20 Church 1924 to 1928 Lay Preacher Grant Street East Side 20 Church Portech Image: Construct Street East Side 20 Grant Street East Side 20 Church Rockett, William 1948 to 1949 Image: Construct Street East Side 20 Church Marine | Grant Street East Side | 24 | House | Whelan, Maurice a | ? to 1957 | | |
| Grant Street East SideHouseRedmanGrant Street East SideHouseHoult, Oliver John1933 to 1970Grant Street East SideHouseHoult, Oliver John1933 to 1970Grant Street East SideGuest HouseBrown, Adrian and TheaForrest Country Guest House.Grant Street East SideGuest HouseOwens, GaryForrest Country Guest House.Grant Street East SideGuest HouseOwens, GaryForrest Country Guest House.Grant Street East Side20ChurchWhitworth, W1909Lay ReaderGrant Street East Side20ChurchFord, Tom1924 to 1928Lay PreacherGrant Street East Side20ChurchFord, Tom1924 to 1928Lay PreacherGrant Street East Side20ChurchFord, Tom1924 to 1928Lay PreacherGrant Street East Side20ChurchRockett, William1948 to 1949Grant Street East Side20ChurchMarriner, Jack1952Grant Street East Side20ChurchMarriner, Jack1952Grant Street East Side20ChurchMarriner, Jack1952Grant Street East Side20ChurchWhitehead, Bill an 1955 to 1957Grant Street East Side20ChurchEvans, Tich and Lo 1958Grant Street East Side20ChurchWhitehead, FrankGrant Street East Side20ChurchMarriner, Jack1952Grant Street East Side20ChurchMcLennan, John195 | Grant Street East Side | 24 | House | Whitehead, Don a | nd Jean | | |
| Grant Street East SideHouseRedmanGrant Street East SideHouseHoult, Oliver John1933 to 1970Grant Street East SideHouseHoult, Oliver John1933 to 1970Grant Street East SideGuest HouseBrown, Adrian and TheaForrest Country Guest House.Grant Street East SideGuest HouseOwens, GaryForrest Country Guest House.Grant Street East SideGuest HouseOwens, GaryForrest Country Guest House.Grant Street East Side20ChurchWhitworth, W1909Lay ReaderGrant Street East Side20ChurchFord, Tom1924 to 1928Lay PreacherGrant Street East Side20ChurchFord, Tom1924 to 1928Lay PreacherGrant Street East Side20ChurchFord, Tom1924 to 1928Lay PreacherGrant Street East Side20ChurchRockett, William1948 to 1949Grant Street East Side20ChurchMarriner, Jack1952Grant Street East Side20ChurchMarriner, Jack1952Grant Street East Side20ChurchMarriner, Jack1952Grant Street East Side20ChurchWhitehead, Bill an 1955 to 1957Grant Street East Side20ChurchEvans, Tich and Lo 1958Grant Street East Side20ChurchWhitehead, FrankGrant Street East Side20ChurchMarriner, Jack1952Grant Street East Side20ChurchMcLennan, John195 | | | | | | | |
| Grant Street East SideHouseRedmanGrant Street East SideHouseHoult, Oliver John1933 to 1970Grant Street East SideHouseHoult, Oliver John1933 to 1970Grant Street East SideGuest HouseBrown, Adrian and TheaForrest Country Guest House.Grant Street East SideGuest HouseOwens, GaryForrest Country Guest House.Grant Street East SideGuest HouseOwens, GaryForrest Country Guest House.Grant Street East Side20ChurchWhitworth, W1909Lay ReaderGrant Street East Side20ChurchFord, Tom1924 to 1928Lay PreacherGrant Street East Side20ChurchFord, Tom1924 to 1928Lay PreacherGrant Street East Side20ChurchFord, Tom1924 to 1928Lay PreacherGrant Street East Side20ChurchRockett, William1948 to 1949Grant Street East Side20ChurchMarriner, Jack1952Grant Street East Side20ChurchMarriner, Jack1952Grant Street East Side20ChurchMarriner, Jack1952Grant Street East Side20ChurchWhitehead, Bill an 1955 to 1957Grant Street East Side20ChurchEvans, Tich and Lo 1958Grant Street East Side20ChurchWhitehead, FrankGrant Street East Side20ChurchMarriner, Jack1952Grant Street East Side20ChurchMcLennan, John195 | Grant Street East Side | | House | Grav | | | |
| Grant Street East SideHouseHoult, Oliver John1933 to 1970House builtGrant Street East SideHouseWerrett, William a1970 to 1979Grant Street East SideGuest HouseBrown, Adrian and TheaForrest Country Guest House.Grant Street East SideGuest HouseOwens, GaryForrest Country Guest House.Grant Street East SideGuest HouseOwens, GaryForrest Country Guest House.Grant Street East Side20ChurchWhitworth, W1909Lay ReaderGrant Street East Side20Church????Grant Street East Side20ChurchFord, Tom1924 to 1928Lay PreacherGrant Street East Side20ChurchCoates, Ernest1929 to ??Lay PreacherGrant Street East Side20ChurchRockett, William1948 to 1949Grant Street East Side20ChurchGrant Street East Side20ChurchMarriner, Jack1952Grant Street East Side20ChurchGrant Street East Side20ChurchMarriner, Jack1952Grant Street East Side20ChurchGrant Street East Side20ChurchWhitehead, Bill an1955 to 1957Grant Street East Side20ChurchForla, Street East Side20ChurchGrant Street East Side20ChurchTevans, Tich and Lo1958 to 1961Grant Street East Side20ChurchForla, Street East Side20ChurchGrant Street East Side20 <td></td> <td></td> <td></td> <td>,</td> <td></td> <td></td> <td></td> | | | | , | | | |
| Grant Street East SideHouseHoult, Oliver John1933 to 1970House builtGrant Street East SideHouseWerrett, William a1970 to 1979Grant Street East SideGuest HouseBrown, Adrian and TheaForrest Country Guest House.Grant Street East SideGuest HouseOwens, GaryForrest Country Guest House.Grant Street East SideGuest HouseOwens, GaryForrest Country Guest House.Grant Street East Side20ChurchWhitworth, W1909Lay ReaderGrant Street East Side20Church????Grant Street East Side20ChurchFord, Tom1924 to 1928Lay PreacherGrant Street East Side20ChurchCoates, Ernest1929 to ??Lay PreacherGrant Street East Side20ChurchRockett, William1948 to 1949Grant Street East Side20ChurchGrant Street East Side20ChurchMarriner, Jack1952Grant Street East Side20ChurchGrant Street East Side20ChurchMarriner, Jack1952Grant Street East Side20ChurchGrant Street East Side20ChurchWhitehead, Bill an1955 to 1957Grant Street East Side20ChurchForla, Street East Side20ChurchGrant Street East Side20ChurchTevans, Tich and Lo1958 to 1961Grant Street East Side20ChurchForla, Street East Side20ChurchGrant Street East Side20 <td>Grant Street East Side</td> <td></td> <td>House</td> <td>Redman</td> <td></td> <td></td> <td></td> | Grant Street East Side | | House | Redman | | | |
| Grant Street East SideHouseWerrett, William a1970 to 1979Grant Street East SideGuest HouseBrown, Adrian and TheaForrest Country Guest House.Grant Street East SideGuest HouseOwens, GaryForrest Country Guest House.Grant Street East SideGuest HouseGuest HouseGuest HouseGrant Street East SideGuest HouseGuest HouseGuest House.Grant Street East Side20ChurchWhitworth, W1909Grant Street East Side20Church????Grant Street East Side20ChurchFord, Tom1924 to 1928Grant Street East Side20ChurchCoates, Ernest1929 to ??Grant Street East Side20ChurchCoates, Ernest1929 to ??Grant Street East Side20ChurchRockett, William1948 to 1949Grant Street East Side20ChurchMarriner, Jack1952Grant Street East Side20ChurchMarriner, Jack1952Grant Street East Side20ChurchMitehead, Bill an1955 to 1957Grant Street East Side20ChurchEvans, Tich and Lo1958 to 1961Grant Street East Side20ChurchTebble, Ken???Grant Street East Side20ChurchTebble, Ken???Grant Street East Side20ChurchTebble, Ken???Grant Street East Side20ChurchTebble, Ken???Grant Street East Side20 | | | | | | | |
| Grant Street East SideHouseWerrett, William a1970 to 1979Grant Street East SideGuest HouseBrown, Adrian and TheaForrest Country Guest House.Grant Street East SideGuest HouseOwens, GaryForrest Country Guest House.Grant Street East SideGuest HouseGuest HouseGuest HouseGrant Street East SideGuest HouseGuest HouseGuest House.Grant Street East Side20ChurchWhitworth, W1909Grant Street East Side20Church????Grant Street East Side20ChurchFord, Tom1924 to 1928Grant Street East Side20ChurchCoates, Ernest1929 to ??Grant Street East Side20ChurchCoates, Ernest1929 to ??Grant Street East Side20ChurchRockett, William1948 to 1949Grant Street East Side20ChurchMarriner, Jack1952Grant Street East Side20ChurchMarriner, Jack1952Grant Street East Side20ChurchMitehead, Bill an1955 to 1957Grant Street East Side20ChurchEvans, Tich and Lo1958 to 1961Grant Street East Side20ChurchTebble, Ken???Grant Street East Side20ChurchTebble, Ken???Grant Street East Side20ChurchTebble, Ken???Grant Street East Side20ChurchTebble, Ken???Grant Street East Side20 | Grant Street East Side | | House | Hoult. Oliver John | 1933 to 1970 | House built | |
| Grant Street East SideGuest House Guest HouseBrown, Adrian and TheaForrest Country Guest House.Grant Street East SideGuest HouseOwens, GaryForrest Country Guest House.Grant Street East SideGuest HouseForrest Country Guest House.Grant Street East Side20ChurchWhitworth, W1909Lay ReaderGrant Street East Side20Church??????Grant Street East Side20ChurchFord, Tom1924 to 1928Lay PreacherGrant Street East Side20ChurchCoates, Ernest1929 to ??Lay PreacherGrant Street East Side20ChurchCoates, Ernest1929 to ??Lay PreacherGrant Street East Side20ChurchRockett, William1948 to 1949Grant Street East Side20ChurchKellam, Fred1949 to 1951Grant Street East Side20ChurchMarriner, Jack1952Grant Street East Side20ChurchMcLennan, John1953Grant Street East Side20ChurchWhitehead, Bill an1955 to 1957Grant Street East Side20ChurchTebble, Ken???Grant Street East Side20ChurchTebble, Ken???Grant Street East Side20ChurchWhitehead, Frank1964 to 1967Grant Street East Side20ChurchRedman, Ray and MarjorieGrant Street East SideGoChurchRedman, Ray and MarjorieGrant Street East Side20< | | | | | | | |
| Grant Street East SideGuest HouseOwens, GaryForrest Country Guest House.Grant Street East SideGuest HouseGuest HouseGuest HouseGrant Street East Side20ChurchWhitworth, W1909Lay ReaderGrant Street East Side20ChurchFord, Tom1924 to 1928Lay PreacherGrant Street East Side20ChurchCoates, Ernest1929 to ??Lay PreacherGrant Street East Side20ChurchRockett, William1948 to 1929Grant Street East SideGrant Street East Side20ChurchRockett, William1948 to 1949Grant Street East Side20ChurchKellam, Fred1949 to 1951Grant Street East Side20ChurchMarriner, Jack1952Grant Street East Side20ChurchWhitehead, Bill an1955 to 1957Grant Street East Side20ChurchEvans, Tich and Lo1958 to 1961Grant Street East Side20ChurchTebble, Ken??Grant Street East Side20ChurchWhitehead, Frank1964 to 1967Grant Street East Side20ChurchRedman, Ray and MarjorieGrant Street East SideGrant Street East Side20ChurchRedman, Ray and MarjorieGrant Street East Side20ChurchWhitehead, Frank1964 to 1967Grant Street East Side20ChurchRedman, Ray and MarjorieGrant Street East Side20ChurchRedman, Ray and Marjorie <t< td=""><td></td><td></td><td></td><td></td><td></td><td></td><td>lest House.</td></t<> | | | | | | | lest House. |
| Grant Street East SideGuest HouseGuest HouseGuest HouseGrant Street East Side20ChurchWhitworth, W1909Lay ReaderGrant Street East Side20Church????Grant Street East Side20ChurchFord, Tom1924 to 1928Lay PreacherGrant Street East Side20ChurchCoates, Ernest1929 to ??Lay PreacherGrant Street East Side20ChurchCoates, Ernest1929 to ??Lay PreacherGrant Street East Side20ChurchRockett, William1948 to 1949Grant Street East Side20ChurchRockett, William1948 to 1949Grant Street East Side20ChurchMarriner, Jack1952Grant Street East Side20ChurchMcLennan, John1953Grant Street East Side20ChurchWhitehead, Bill an1955 to 1957Grant Street East Side20ChurchEvans, Tich and Lo1958 to 1961Grant Street East Side20ChurchTebble, Ken???Grant Street East Side20ChurchWhitehead, Frank1964 to 1967Grant Street East Side20ChurchRedman, Ray and MarjorieGrant Street East Side20ChurchRedman, Ray and Marj | | | | | | | |
| Grant Street East Side20ChurchWhitworth, W1909Lay ReaderGrant Street East Side20Church????Grant Street East Side20ChurchFord, Tom1924 to 1928Lay PreacherGrant Street East Side20ChurchCoates, Ernest1929 to ??Lay PreacherGrant Street East Side20ChurchCoates, Ernest1929 to ??Lay PreacherGrant Street East Side20ChurchCoates, Ernest1929 to ??Lay PreacherGrant Street East Side20ChurchRockett, William1948 to 1949Grant Street East Side20ChurchRockett, William1948 to 1949Grant Street East Side20ChurchMarriner, Jack1952Grant Street East Side20ChurchMarriner, Jack1952Grant Street East Side20ChurchWhitehead, Bill an1953 to 1957Grant Street East Side20ChurchEvans, Tich and Lo1958 to 1961Grant Street East Side20ChurchTebble, Ken???Grant Street East Side20ChurchWhitehead, Frank1964 to 1967Grant Street East Side20ChurchRedman, Ray and MarjorieGrant Street East Side20Church | | | | | | | |
| Grant Street East Side20Church????Grant Street East Side20ChurchFord, Tom1924 to 1928 Lay PreacherGrant Street East Side20ChurchCoates, Ernest1929 to ??Lay PreacherGrant Street East Side20ChurchCoates, Ernest1929 to ??Lay PreacherGrant Street East Side20ChurchRockett, William1948 to 1949Grant Street East Side20ChurchRockett, William1949 to 1951Grant Street East Side20ChurchMarriner, Jack1952Grant Street East Side20ChurchMcLennan, John1953Grant Street East Side20ChurchWhitehead, Bill an1955 to 1957Grant Street East Side20ChurchEvans, Tich and Lo1958 to 1961Grant Street East Side20ChurchTebble, Ken???Grant Street East Side20ChurchWhitehead, Frank1964 to 1967Grant Street East Side20ChurchRedman, Ray and MarjorieGrant Street East Side20ChurchRedman, Ray and MarjorieGrant Street East Side20ChurchRedman, Ray and MarjorieGrant Street East Side20ChurchRedman, Ray and Marjorie | | | Guest nouse | | | | |
| Grant Street East Side20Church????Grant Street East Side20ChurchFord, Tom1924 to 1928 Lay PreacherGrant Street East Side20ChurchCoates, Ernest1929 to ??Lay PreacherGrant Street East Side20ChurchCoates, Ernest1929 to ??Lay PreacherGrant Street East Side20ChurchRockett, William1948 to 1949Grant Street East Side20ChurchRockett, William1949 to 1951Grant Street East Side20ChurchMarriner, Jack1952Grant Street East Side20ChurchMcLennan, John1953Grant Street East Side20ChurchWhitehead, Bill an1955 to 1957Grant Street East Side20ChurchEvans, Tich and Lo1958 to 1961Grant Street East Side20ChurchTebble, Ken???Grant Street East Side20ChurchWhitehead, Frank1964 to 1967Grant Street East Side20ChurchRedman, Ray and MarjorieGrant Street East Side20ChurchRedman, Ray and MarjorieGrant Street East Side20ChurchRedman, Ray and MarjorieGrant Street East Side20ChurchRedman, Ray and Marjorie | Grant Street East Side | 20 | Church | Whitworth W | 1909 | Lav Reader | |
| Grant Street East Side20ChurchFord, Tom1924 to 1928Lay PreacherGrant Street East Side20ChurchCoates, Ernest1929 to ??Lay PreacherGrant Street East Side20ChurchRockett, William1948 to 1949Grant Street East Side20ChurchRockett, William1948 to 1949Grant Street East Side20ChurchKellam, Fred1949 to 1951Grant Street East Side20ChurchMarriner, Jack1952Grant Street East Side20ChurchMcLennan, John1953Grant Street East Side20ChurchWhitehead, Bill an1955 to 1957Grant Street East Side20ChurchEvans, Tich and Lo1958 to 1961Grant Street East Side20ChurchTebble, Ken???Grant Street East Side20ChurchWhitehead, Frank1964 to 1967Grant Street East Side20ChurchRedman, Ray and MarjorieGrant Street East Side20ChurchMatheson, Kevin and JuneGrant Street East Side20ChurchRedman, Ray and Marjorie | | | | | | | |
| Grant Street East Side20ChurchCoates, Ernest1929 to ??Lay PreacherGrant Street East Side20ChurchRockett, William1948 to 1949Grant Street East Side20ChurchRockett, William1949 to 1951Grant Street East Side20ChurchKellam, Fred1949 to 1951Grant Street East Side20ChurchMarriner, Jack1952Grant Street East Side20ChurchMcLennan, John1953Grant Street East Side20ChurchWhitehead, Bill an1955 to 1957Grant Street East Side20ChurchEvans, Tich and Lo1958 to 1961Grant Street East Side20ChurchTebble, Ken???Grant Street East Side20ChurchWhitehead, Frank1964 to 1967Grant Street East Side20ChurchRedman, Ray and MarjorieGrant Street East SideGrant Street East Side20ChurchMatheson, Kevin and JuneMatheson, Kevin and June | | | | | | Lav Preacher | |
| Grant Street East Side20ChurchRockett, William1948 to 1949Grant Street East Side20ChurchRockett, William1948 to 1949Grant Street East Side20ChurchKellam, Fred1949 to 1951Grant Street East Side20ChurchMarriner, Jack1952Grant Street East Side20ChurchMcLennan, John1953Grant Street East Side20ChurchWhitehead, Bill an1955 to 1957Grant Street East Side20ChurchEvans, Tich and Lo1958 to 1961Grant Street East Side20ChurchTebble, Ken???Grant Street East Side20ChurchWhitehead, Frank1964 to 1967Grant Street East Side20ChurchRedman, Ray and MarjorieGrant Street East Side20ChurchMatheson, Kevin and JuneGrant Street East Side20ChurchMatheson, Kevin and June | | | | | | | |
| Grant Street East Side20ChurchRockett, William1948 to 1949Grant Street East Side20ChurchKellam, Fred1949 to 1951Grant Street East Side20ChurchMarriner, Jack1952Grant Street East Side20ChurchMcLennan, John1953Grant Street East Side20ChurchWhitehead, Bill an1955 to 1957Grant Street East Side20ChurchEvans, Tich and Lo1958 to 1961Grant Street East Side20ChurchTebble, Ken???Grant Street East Side20ChurchWhitehead, Frank1964 to 1967Grant Street East Side20ChurchRedman, Ray and MarjorieGrant Street East Side20ChurchRedman, Ray and MarjorieGrant Street East Side20ChurchMatheson, Kevin and June | | | | | 1929 (0 : : | | |
| Grant Street East Side20ChurchKellam, Fred1949 to 1951Grant Street East Side20ChurchMarriner, Jack1952Grant Street East Side20ChurchMcLennan, John1953Grant Street East Side20ChurchWhitehead, Bill an1955 to 1957Grant Street East Side20ChurchEvans, Tich and Lo1958 to 1961Grant Street East Side20ChurchTebble, Ken???Grant Street East Side20ChurchWhitehead, Frank1964 to 1967Grant Street East Side20ChurchRedman, Ray and MarjorieGrant Street East Side20ChurchMatheson, Kevin and June | | | | Rockett William | 10/8 to 10/0 | | |
| Grant Street East Side20ChurchMarriner, Jack1952Grant Street East Side20ChurchMcLennan, John1953Grant Street East Side20ChurchWhitehead, Bill an1955 to 1957Grant Street East Side20ChurchEvans, Tich and Lo1958 to 1961Grant Street East Side20ChurchTebble, Ken???Grant Street East Side20ChurchWhitehead, Frank1964 to 1967Grant Street East Side20ChurchRedman, Ray and MarjorieGrant Street East Side20ChurchMatheson, Kevin and June | | | | | | | |
| Grant Street East Side20ChurchMcLennan, John1953Grant Street East Side20ChurchWhitehead, Bill an1955 to 1957Grant Street East Side20ChurchEvans, Tich and Lo1958 to 1961Grant Street East Side20ChurchTebble, Ken???Grant Street East Side20ChurchWhitehead, Frank1964 to 1967Grant Street East Side20ChurchRedman, Ray and MarjorieGrant Street East Side20ChurchMatheson, Kevin and June | | | | | | | |
| Grant Street East Side20ChurchWhitehead, Bill an1955 to 1957Grant Street East Side20ChurchEvans, Tich and Lo1958 to 1961Grant Street East Side20ChurchTebble, Ken???Grant Street East Side20ChurchWhitehead, Frank1964 to 1967Grant Street East Side20ChurchRedman, Ray and MarjorieGrant Street East Side20ChurchMatheson, Kevin and June | | | | | | | |
| Grant Street East Side20ChurchEvans, Tich and Lo1958 to 1961Grant Street East Side20ChurchTebble, Ken???Grant Street East Side20ChurchWhitehead, Frank1964 to 1967Grant Street East Side20ChurchRedman, Ray and MarjorieGrant Street East Side20ChurchMatheson, Kevin and JuneImage: Side SideImage: Side Side20ChurchGrant Street East Side20ChurchMatheson, Kevin and June | | | | | | | |
| Grant Street East Side20ChurchTebble, Ken???Grant Street East Side20ChurchWhitehead, Frank1964 to 1967Grant Street East Side20ChurchRedman, Ray and MarjorieGrant Street East Side20ChurchMatheson, Kevin and JuneImage: Side Side00000000000 | | | | | | | |
| Grant Street East Side20ChurchWhitehead, Frank1964 to 1967Grant Street East Side20ChurchRedman, Ray and MarjorieGrant Street East Side20ChurchMatheson, Kevin and JuneImage: Street East Side20ChurchMatheson, Kevin and June | | | | | | | |
| Grant Street East Side20ChurchRedman, Ray and MarjorieGrant Street East Side20ChurchMatheson, Kevin and JuneImage: Image: | | | | | | | |
| Grant Street East Side 20 Church Matheson, Kevin and June | | | | | | | |
| | | | | | - | | |
| Grant Street East Side Church of Image: Church of | Grant Street East Side | 20 | Church | iviatrieson, Kevin a | na june | | |
| Grant Street East Side Church of Chu | | | | | | | |
| | Grant Street East Side | | Church of | | | | |
| | | | | | | | |

| Grant Street East Side | | Otway Shire | | | |
|---------------------------|----------|---------------------|-------------------|--------------|-----------------------------------------------------------|
| Grant Street East Side | | Public Hall | | 1966 | New hall replaced |
| | | | | 1500 | |
| Grant Street East Side | | School | Grenness, Harold | 1906 | Residence formed |
| Grant Street East Side | | School | O'Donnell, Denis | | School residence - |
| Grant Street East Side | | School | Wilson, Ernest | | School residence - |
| Grant Street East Side | | School | Webster, Thomas | 1913 to 1922 | School residence |
| Grant Street East Side | | School | Dawson, William | 1923 (0 1927 | |
| Grant Street East Side | | School | Semmel, Thomas | 1928 to 1934 | |
| Grant Street East Side | | School | Oldham, Ernest | 1928 to 1934 | |
| Grant Street East Side | | School | Treadwell, Ernest | 1936 | |
| Grant Street East Side | | School | Amor, Robert | 1937 to 1940 | |
| Grant Street East Side | | School | Keating, Len | 1937 to 1940 | |
| Grant Street East Side | | School | | | |
| Grant Street East Side | | | Cutts, Francis | 1944 to 1945 | |
| | <u> </u> | School | Hall, Ron | 1945 to 1946 | |
| Grant Street East Side | | School | Roach, Joseph | 1946 to 1947 | |
| Grant Street East Side | | School | Bold, John | 1947 to 1950 | |
| Grant Street East Side | | School | Shilcock, John | 1951 to 1953 | |
| Grant Street East Side | | School residence | Lynch, William | 1953 to 1961 | Original residence demolished 1961 |
| Grant Street East Side | | School | Rice, George | 1962 to 1963 | |
| Grant Street East Side | | School | Anderson, Murray | 1964 to 1966 | |
| Grant Street East Side | | School | Murdoch, George | 1967 to 1970 | |
| Grant Street East Side | | School | Healy, James | 1971 to 1973 | |
| Grant Street East Side | | School | Keane, Elizabeth | 1974 | |
| Grant Street East Side | | School | Smith, Don | 1975 to ? | |
| Grant Street East Side | | School | ???? | ??? | |
| Grant Street East Side | | School | ???? | ??? | |
| Grant Street East Side | | School | ???? | ??? | |
| Grant Street East Side | | School | ???? | ??? | |
| Grant Street East Side | | School | ???? | ??? | |
| | | | | | |
| Grant Street East Side | | State School | | 1906 | Original school at Yaugher 1885 to 1905. New school |
| | | | | | |
| Grant Street East Side | | Catholic Church | St Joseph's | 1925 to 1974 | Church sold to ???. In 1993 |
| Grant Street East Side | | Feral Gallery | Avitabile, Robert | 1994 to 200? | |
| Grant Street East Side | | Dwelling for | | 2005 to 200? | |
| | | | | | |
| Grant Street Extension So | 77 | Land | | | |
| | | | | | |
| Grant Street Extension So | 75 | Land | | | |
| | | | | | |
| Grant Street Extension So | 73 | House | Frizon, June | | |
| | | | | | |

| Grant Street Extension So | 71 | Land | | | |
|---------------------------|----|---------------|------------------|--------------|--------------------------|
| | /1 | Lanu | | | |
| Grant Street Extension So | 69 | ??? | ? | | |
| Grunt Street Extension So | 05 | | • | | |
| Grant Street Extension So | 67 | House | McKie, Bob and | 1956 | |
| Grant Street Extension So | 67 | House | Doyle, Mort | 1000 | |
| | | | | | |
| Grant Street Extension So | 65 | ?? | ? | | |
| | | | • | | |
| Grant Street Extension So | 63 | House | Robertson, Bob | 1936 | |
| Grant Street Extension So | 63 | House | Shepherd, Frank | 1946 | |
| Grant Street Extension So | 63 | House | Oakley, Gordon | 1950 | |
| Grant Street Extension So | 63 | House | Stephens, Albert | 1953 | |
| | | | | | |
| Grant Street Extension So | ? | RoadHouse | ?? | ??? | |
| Grant Street Extension So | ? | RoadHouse | O'Neil, Dick | 1940 | |
| Grant Street Extension So | ? | RoadHouse | Jackson, Harry | 1946 | |
| Grant Street Extension So | ? | RoadHouse | Cole, Lionel | 1952 | |
| | | | | | |
| Grant Street Extension So | 40 | House | Hanetts, Marie | 1939 | |
| Grant Street Extension So | 40 | House | McDonough | ? to 1962 | |
| | | | | | |
| Grant Street Extension | | Catholic Hall | Known as the | | Used as a Catholic |
| South | 42 | site? | Independent Hall | 1928 to 1962 | Social Club. |
| South | | siter | Independent Hair | | Original Trustees |
| | | | | | |
| Grant Street Extension So | 44 | House | Stephens, Ivan | 1953 | |
| | | | | | |
| Grant Street Extension So | 46 | House | Brady, Pat | 1943 | |
| | | | | | |
| Grant Street Extension So | 48 | ??? | ? | | |
| | | | | | |
| Grant Street Extension So | 50 | House | Sanderson, Frank | 1959 | |
| Grant Street Extension So | 50 | House | Ray, Doug | 1965 | |
| Grant Street Extension So | 50 | House | Then new house | | |
| | | | | | |
| Grant Street Extension So | 52 | House | Trew, Darkie and | | |
| Grant Street Extension So | 52 | House | Marriner, George | | |
| Grant Street Extension So | 52 | House | Hosewood, | | |
| | | | | | |
| Grant Street Extension So | 54 | House | Attwood, Ted | | |
| | | | | | |
| Grant Street Extension So | 56 | ??? | ? | | |
| | | | | | |
| Grant Street Extension So | 58 | ??? | ? | | |
| | | | | | |
| Grant Street Extension So | 60 | House | New house on | | |



| Grant Street East | | East side of street | East side of street | |
|---------------------------|----|-------------------------------|--------------------------------|--------------|
| | | | | |
| Grant Street East | | House | Attwood | |
| | | | | |
| Grant Street East | | House | Marriner | |
| | | | | |
| Grant Street East | | House | Osborne | |
| | | | | |
| Grant Street East | | House | Stephens | |
| | | | | |
| Grant Street East | 26 | Garage | Brady, Terry and Mary | 1928 to 1945 |
| Grant Street East | 26 | Garage | Leslie, Bob | |
| Grant Street East | 26 | General Store | Whelan, Annie | 1947 to 1949 |
| Grant Street East | 26 | General Store | Stevenson, Hec | 1949 to 1955 |
| Grant Street East | 26 | General Store | Voake, Martin & Joan | 1955 to 1960 |
| Grant Street East | 26 | General Store | Bray, Louis and Vida | 1960 to 1963 |
| Grant Street East | 26 | General Store | Clarkson, Keith and | 1963 |
| Grant Street East | 26 | General Store | Gould, Les | |
| Grant Street East | 26 | General Store | Little, Joe and Mary | |
| Grant Street East | 26 | General Store | Bennett, Bill | |
| Grant Street East | 26 | General Store and Post Office | Greaves, N & V | ? to 1983 |
| Grant Street East | 26 | General Store and Post Office | Fell, Jim and McAlpin, | 1983 to 1988 |
| Grant Street East | 26 | General Store and Post Office | Coverdale, T | 1988 to ?? |
| Side | | | | |
| Grant Street East | 26 | General Store | Hunt, Peter & | |
| Side | - | | Johnstone, Janelle | |
| Grant Street East | 26 | General Store Premises | Vacant | ??? to 2009 |
| Side | | | | |
| Grant Street East | 26 | Brewery and café | Bradshaw, Matt and | 2010 to date |
| Side | | | Sharon | |
| Current Churcht Frank | | | | |
| Grant Street East | 24 | House | Brown, Jack | 1950s |
| Side Grant Street East | 1 | | Whelan, Maurice and | |
| Side | 24 | House | | ? to 1957 |
| Grant Street East | | | Margaret Whitehead, Don and | |
| Side | 24 | House | | |
| | | | Jean | |
| Grant Street East | | | | |
| Side | | House | Gray | |
| | | | | |
| Grant Street East | | | | |
| Side | | House | Redman | |
| 0.00 | 1 | | | |


| Grant Street East Side | | House | Hoult, Oliver John and Maria (nee Penman) | 1933 to 1970 |
|---------------------------|----|---------------------|----------------------------------------------|--------------|
| Grant Street East Side | | House | Werrett, William and Lena | 1970 to 1979 |
| Grant Street East Side | | Guest House | Brown, Adrian and Thea | |
| Grant Street East Side | | Guest House | Owens, Gary | |
| Grant Street East Side | | Guest House | | |
| | | | | |
| Grant Street East Side | 20 | Church Manse | Whitworth, W | 1909 |
| Grant Street East Side | 20 | Church Manse | ?? | ?? |
| Grant Street East Side | 20 | Church Manse | Ford, Tom | 1924 to 1928 |
| Grant Street East Side | 20 | Church Manse | Coates, Ernest | 1929 to ?? |
| Grant Street East Side | 20 | Church Manse | | |
| Grant Street East Side | 20 | Church Manse rented | Rockett, William | 1948 to 1949 |
| Grant Street East Side | 20 | Church Manse rented | Kellam, Fred | 1949 to 1951 |
| Grant Street East Side | 20 | Church Manse rented | Marriner, Jack | 1952 |
| Grant Street East Side | 20 | Church Manse rented | McLennan, John | 1953 |
| Grant Street East Side | 20 | Church Manse rented | Whitehead, Bill and Shirley | 1955 to 1957 |
| Grant Street East Side | 20 | Church Manse rented | Evans, Tich and Lorraine | 1958 to 1961 |
| Grant Street East Side | 20 | Church Manse rented | Tebble, Ken | ??? |
| Grant Street East Side | 20 | Church Manse rented | Whitehead, Frank and Jean | 1964 to 1967 |
| Grant Street East Side | 20 | Church Manse rented | Redman, Ray and Marjorie | |
| Grant Street East Side | 20 | Church Manse rented | Matheson, Kevin and June | |
| | | | | |
| Grant Street East Side | | Church of England | | |
| | | | | |

| Grant Street East Side | Otway Shire Depot | | |
|---------------------------|-------------------|-------------------|--------------|
| Grant Street East Side | Public Hall | | 1966 |
| | | | |
| Grant Street East Side | School residence | Grenness, Harold | 1906 |
| Grant Street East Side | School residence | O'Donnell, Denis | 1908 to 1918 |
| Grant Street East Side | School residence | Wilson, Ernest | 1919 to 1922 |
| Grant Street East Side | School residence | Webster, Thomas | 1923 to 1927 |
| Grant Street East Side | School residence | Dawson, William | 1927 |
| Grant Street East Side | School residence | Semmel, Thomas | 1928 to 1934 |
| Grant Street East Side | School residence | Oldham, Ernest | 1934 to 1936 |
| Grant Street East Side | School residence | Treadwell, Ernest | 1936 |
| Grant Street East Side | School residence | Amor, Robert | 1937 to 1940 |
| Grant Street East Side | School residence | Keating, Len | 1941 to 1944 |
| Grant Street East Side | School residence | Cutts, Francis | 1944 to 1945 |
| Grant Street East Side | School residence | Hall, Ron | 1945 to 1946 |
| Grant Street East Side | School residence | Roach, Joseph | 1946 to 1947 |
| Grant Street East Side | School residence | Bold, John | 1947 to 1950 |
| Grant Street East Side | School residence | Shilcock, John | 1951 to 1953 |
| Grant Street East Side | School residence | Lynch, William | 1953 to 1961 |
| Grant Street East Side | School residence | Rice, George | 1962 to 1963 |
| Grant Street East Side | School residence | Anderson, Murray | 1964 to 1966 |

| | 1 | | | |
|---------------------------------|----|-----------------------------|-------------------------------|--------------|
| Grant Street East Side | | School residence | Murdoch, George | 1967 to 1970 |
| Grant Street East Side | | School residence | Healy, James | 1971 to 1973 |
| Grant Street East Side | | School residence | Keane, Elizabeth | 1974 |
| Grant Street East Side | | School residence | Smith, Don | 1975 to ? |
| Grant Street East Side | | School residence | ???? | ??? |
| Grant Street East Side | | School residence | ???? | ??? |
| Grant Street East Side | | School residence | ???? | ??? |
| Grant Street East Side | | School residence | ???? | ??? |
| Grant Street East Side | | School residence | ???? | ??? |
| | | | | |
| Grant Street East Side | | State School | | 1906 |
| | | | | |
| Grant Street East Side | | Catholic Church | St Joseph's | 1925 to 1974 |
| Grant Street East Side | | Feral Gallery | Avitabile, Robert and Ilsa | 1994 to 200? |
| Grant Street East Side | | Dwelling for hotel operator | | 2005 to 200? |
| | | | | |
| Grant Street Extension South | 77 | Land | | |
| Grant Street Extension South | 75 | Land | | |
| Grant Street Extension South | 73 | House | Frizon, June | |
| Grant Street Extension South | 71 | Land | | |

| Grant Street | 60 | 222 | 2 | |
|-----------------|----|---------------------|------------------------|--------------|
| Extension South | 69 | ??? | ? | |
| | | | | |
| Grant Street | 67 | House | McKie, Bob and Anne | 1956 |
| Extension South | 07 | liouse | Wickle, Bob and Anne | 1950 |
| Grant Street | 67 | House | Doyle, Mort | |
| Extension South | 07 | 110030 | | |
| | | | | |
| Grant Street | 65 | ?? | ? | |
| Extension South | 05 | :: | : | |
| | | | | |
| Grant Street | 63 | House | Debortson Deb | 1026 |
| Extension South | 05 | House | Robertson, Bob | 1936 |
| Grant Street | 62 | lleves | | 1046 |
| Extension South | 63 | House | Shepherd, Frank | 1946 |
| Grant Street | 62 | | | 4050 |
| Extension South | 63 | House | Oakley, Gordon and Flo | 1950 |
| Grant Street | | | | |
| Extension South | 63 | House | Stephens, Albert | 1953 |
| | | | | |
| Grant Street | | | | |
| Extension South | ? | RoadHouse site | ?? | ??? |
| Grant Street | | | | |
| Extension South | ? | RoadHouse site | O'Neil, Dick | 1940 |
| Grant Street | | | | |
| Extension South | ? | RoadHouse site | Jackson, Harry | 1946 |
| Grant Street | | | | |
| Extension South | ? | RoadHouse site | Cole, Lionel | 1952 |
| | | | | |
| Grant Street | | | | |
| Extension South | 40 | House | Hanetts, Marie | 1939 |
| Grant Street | | | | |
| Extension South | 40 | House | McDonough | ? to 1962 |
| | | | | |
| | | | | |
| | | | | |
| | | | | |
| Grant Street | | | Known as the | 4000 - 4000 |
| Extension South | 42 | Catholic Hall site? | Independent Hall | 1928 to 1962 |
| | | | | |
| | | | | |
| | | | | |
| | | | | |
| Grant Street | 44 | House | Stephens, Ivan and | 1953 |
| Extension South | | | Rene | |
| | | | | |

| Grant Street | 46 | House | Brady, Pat | 1943 |
|---------------------------------|----|-------|----------------------------------|------|
| Extension South | | | | |
| Grant Street Extension South | 48 | ??? | ? | |
| | | | | |
| Grant Street Extension South | 50 | House | Sanderson, Frank 1959 | |
| Grant Street Extension South | 50 | House | Ray, Doug | 1965 |
| Grant Street Extension South | 50 | House | Then new house built on block | |
| | | | | |
| Grant Street Extension South | 52 | House | Trew, Darkie and Mavis | |
| Grant Street Extension South | 52 | House | Marriner, George and Anne | |
| Grant Street Extension South | 52 | House | Hosewood, George | |
| | | | | |
| Grant Street Extension South | 54 | House | Attwood, Ted | |
| | | | | |
| Grant Street Extension South | 56 | ??? | ? | |
| | | | | |
| Grant Street Extension South | 58 | ??? | ? | |
| | | | | |
| Grant Street Extension South | 60 | House | New house on block | |



Leased from Brady

Post Office business moved here from 1984

Post Office relocated to other side of road 1988

House built Forrest Country Guest House. Forrest Country Guest House. Lay Reader Lay Preacher Lay Preacher

| New hall replaced orig | nal hall in S | tation Stre |
|-------------------------------------------------------------------------------------------------|---------------|-------------|
| Residence formed from the old Yaugher school building | | |
| School residence - in poor condition School residence - rear verandah added 1921 | | |
| | | |
| | | |
| | | |
| | | |
| Original residence demolished 1961 for new Infant Room. New house built for teacher | | |
| | | |

| Original school at |
|------------------------|
| Yaugher 1885 to |
| 1905. New school |
| opened at Forrest |
| • |
| 1906. Additional |
| classroom added |
| 1916 |
| |
| Church sold to ???. In |
| 1993 building turned |
| into art gallery and |
| café |
| |
| |
| |
| |
| |
| |
| |
| |
| |
| |
| |
| |
| |

| Used as a Catholic |
|-----------------------|
| |
| Social Club. Original |
| Trustees were Pat |
| |
| Hurley, Terry Brady, |
| Perc Hammond, Ed |
| Jonas and Bill |
| |
| Mulhare |
| |
| |
| |
| |
| |
| |

| | | |
|--|------|--|
| | | |
| | | |
| | | |
| | | |
| | | |
| | | |
| | | |
| | | |
| | | |
| | | |
| | | |
| | | |
| | | |
| | | |
| | | |
| | | |
| | | |
| | | |
| | | |
| | | |
| | | |

John James 2010

Property Names - Barwon Downs Area - 1920 to 1960's.

Birregurra Forrest Road

"Sunnybrae." Restaurant. John & Mary Bickett1878. next to Whoorel Cemetery.

180 "Sunnybrae" up Wickham's Road Charles & Doris Maxwell

4325." The Point" James McCallum?(I will have to check his name) he had three daughters Ena McCallum married Ewan Coulson Alison m Crossley m Thomas and Jessie m Ron Beckman,

365 "Studbrook" Bennie Darcy then Madge Darcy

370 "Elgatta" Built by Eugene [Gene] Darcy. &his wife Barbara[nee Tehan] Eugene 's father was the politican Tom Darcy [Member for Polwarth 1958-1970] Tom Darcy lived on the Dean's Marsh Road property name "Elderwood"

425 "Buntingdale" on 19/6/1911 Mr John Dunse paid 13 Pounds an acre, at auction for "Buntingdale" [158 acres]

465 "Fairholme" Mr. K. Waldeck in 1906 then Mr Horace Lidgerwood then 1918 Ardill (Jim) & Edith Brien nee Wickham. Alan & Peg Brien's family lived there and the family still own it. Alan was born in 1913 . Mobil which was Vacuum Oil Co. depot was here. Alan Brien drove the truck and delivered petrol (I think Frank Green bought the business in 1930s????). Myrtle [married George Seers], Ida married Col Stewart who held a motor cycle world record, on a Norton motor cycle. Cyril , the fourth child , married Muriel and lived at "Orana" near Lidgerwoods Seeds. Cyril caught polio at the age of 12 . Cyril was born in 1919 .The youngest child, Una married Lester Bush , and lived at "ParkView" at Pennyroyal near Deans Marsh.

It is also important to realize that the name Fairholme refers also to the district around "Fairholm". For Example the Andersen family lived in Telegraph Road, and their address would have been Fairholm. Victoria. near Birregurra. Andersen is Danish in origin.

530 "Mission Banks." formerly Buntingdale Mission then Harold Edwin Beach [died 1939] & Mabel Caroline Beach[nee Simonds] Mabel Caroline died in 1932 then Len Beach[died 1958] & Joan Beach [nee Dorman] whose daughter Angela married Dave Hobill.

531 Site Of Fairholm School 1918-1968

Corner Deepdene Road [known as" Whacker's corner"] Mr Edmonson then Mr Walters then Arthur ['Whacker" & Betty Maguire] (Part Deepdene Closer Settlement)

660 "Longacres" Hampshire [Mr Hampshire had 18 children] We think that he only had one wife Then Tom & May Curtis.. who lived there around about-1945.

Telegraph Road. Named after the Telegraph Line which went along here . It continued on ,down Callahan's Lane to Apollo Bay Cable Station, then to Tasmania , then the world.

Down Telegraph Road there were once three houses. Fred & Mavis Trigg [rented Darcy's House]

80 "Berwin Banks" William Henry Phillips [born 1909], & his wife Dorothy Muriel. Bill &Jeff Phillips and their two sisters grew up here. The Andersen Family. Lived in Telegraph Road. This is the correct spelling of Andersen. The Andersen family moved to Telegraph Road in Dec 1940. (Sam Crabbe's house]. Marj Crabbe was nee Andersen.

420 "Riverdale" [Telegraph Road} Herb McPadden house built approx 1910. Herb was unmarried until 1941, when he married Ruby Evelyn Taylor. Ruby died in 1968. Her daughter Lorna Gabrielle Halliwell [nee Taylor] was born in 1913] and she eventually sold Riverdale in 1973. Lorna Gabrielle ["Gay"] was the wife of Alan Neville Halliwell and they moved to Launceston [Tas.] Alan Neville Halliwell had farmed for a short time [before his marriage] up near Forrest. Vic. Bill& Doris Maguire and family lived at "Riverdale" before they moved to Wallace Road Barwon Downs in about 1949. Bill & Doris Maguire rented "Riverdale" from Herb McPadden

Birregurra- Forrest Road.

705 "Myamba" Percy Dorman then 1968 Graham Brien purchased it and in 1971-2 built house and Graham and Janet lived there until 1987 when Albert and Maurine moved there until [Albert died in 2002] Maurine predeceased him in 2000. Between "Myamba" & "Ard Mohr " Frank Darcy [unmarried] owned a farm it was on the same side of the road as "Myamba" and " Ard Mohr" and is where old pine trees are well back from the main road.

960" Attunga". Bill Farquharson [who lived at Pennyroyal] farmed here, but there was no house. Then in 1952 Harold & Muriel Brien [nee Nicholas] who built the two brick houses, one at the front for his mother Jane Brien nee Bush. [Harold died in1982]. Heather Smith [nee Brien] grew up here from age 7. Harold and his brother Albert grew up at "Daraga", on the Birregurra-Lorne Road, and he and Muriel lived there, and at "Como", with Harold's parents, when Harold & Muriel were first married.

965 "Ard Mohr." Alex McLennan [who was buried at Warncoort Cemetery] & his wife Edie nee Wallace then Albert Brien& Family purchased Ard Mohr in 1952.

Division Road. You cross Timmins Creek as you approach The Wine Shanty "Farmer's Hotel" corner. The Wine Shanty closed early in the 1920's.Tony Darcy was the publican, Tom Darcy and his siblings Mick, Nellie and Jack attended Murroon School. The Last Publican was Mr Denmead.

"Fern Bank' maybe this property was where I have placed Myrtle Bank????

"Myrtle Bank" Opposite the Wine Shanty [On the South East corner of Birregurra-Forrest Road George Lidgerwood then Arthur Green Then McLean Then Jack Shanahan. That block was known as Keatings.

"Wongan Hills" George & Margaret Green . [Margaret nursed in Western Aust.] The Wongan Hills are north –east of Perth.

"Cherry Tree" John Crutch [who selected 13,000 acres], Tom Mulder; Brown, John McCready bought this property in 1946

"Cugulla" Richard Gannon {In Gannon Road}

Cloverlea [600 Murroon Road] Gannon family since 19------ The house at "Cloverlea "was built about 1941 when Les & Olive were married.

Birregurra-Forrest Road.

"Brae Heid [gateway used to be in Birregurra –Forrest Road more or less opposite Creamery Road]] Donald McLennan then Annie & Archie McLean [Annie was nee McLennan] then Jack and Ellen Shanahan When Noel & Marie Callahan got married[in about 1970s, Jack Shanahan's daughter, Eileen Callahan, moved from Mahers Road, and went to live with her father and her brother Frank, at Brae Heid. Then Barry and Lois Chamberlain (who sold their farm up near Clarrie Greens] to buy Brae Heid, then when Chamberlains sold, John Waddell bought Jack Shanahan's house, and land, and Ron & Jenny Cunnington bought the south part, after John Waddell subdivided. Brae Heid original wool shed was opposite" Ripplebrook" main gate.

1425 "Ripplebrook." Gabriel Taylor [Died in 1904] & his wife Annie (nee Mc Sporran] Annie died in 1939. Then Albert Ernest Taylor [Killed in action in Belgium in 1917] His Service Number is 3437 . Then to his daughter, Lorna Gabrielle ["Gay"] Taylor , who married Alan Neville Halliwell . When Alan N Halliwell went to Launceston [Tas] Mr. Finley Clissold rented "Ripplebrook" for a while , then Alec Newcombe rented "Ripplebrook" before he purchased 1535 "Fairview' in 1965.

1530 "Yanum "Dosh McLennan Then Hec Heal [Who, I think named it "Yanum"], previously it was part of "Fern Grove "then Alf Coutts then Bob& Mavis Halliday.[Who moved down from Forrest, in when Barwon Water compulsorily acquired their farm to build the West Barwon Dam. Hec Heal put the present house there. It was originally Jack Hayden's house which had been up beside "Blackwood" 1630.

1535 'Fair View " Joe Taylor then Jack Taylor then Albert William Taylor then Alec Newcombe & his wife Shirley nee Ubergang, who farmed there from 1965-1975.

Presbyterian Church built on a block, originally part of "Ferngrove" Last Service held in 1998---Now a holiday home.

1572 The old Fire Station (built 1966], on land donated by Wilson & Loma Cunnington and, across the road is "Mariposa" on a quarter acre. Mrs Brown lived here then Arthur &Isobel Green then Jimmy Whelan & his wife Ivy [nee Marendaz] "Mariposa" is on the east side of the hall .The new hall, was built by voluntary labour in 1991. The new hall was built on the site of the old hall which had served the community since 1903.

1577 In the year 1926 the Public Tennis Courts were situated here. Later, Frank ["Frosty'] & Marj Harrington built a house here.

1579 This house came down from up in the Otways in 1909. for Arthur George Mackie [Sawmiller] then Hilda Jane Mackie in 1925. then in 1938 Eileen Tebble then in 1975 John Tebble then in 1982 Peter & Edith Strickland then L & M Warnock 1984-1992.

1678 Pitkethly's Shop Built on block originally part of "Ferngrove"

1580 "Woodlands" Brick house built by Wilson & Loma Cunnington in 1956 on approximately 95 Acres purchased from Alec McLennan. Wilson & Loma's farm was originally part of "Ferngrove". The bricks for the house were made at Kincaid's Brickworks in Colac.

1581 Lillian Stephens (Frank's mother & Mona's mother-in-law]

Next door to Lillian Stephens lived Mary Muir who later married Bill Bligh.

1586 The old teacher's residence, which came down from Durham lead near Garabaldi in 1949. First occupant was a teacher named Norman Hine. It was condemmed in 1967 and in 1983 a brick teacher's residence was built at 1692 up toward Rod& Frances Hehirs. Frances (nee Bowtell] and Rod went to live at Churchable Queensland in 2003. The old teacher's residence became Dawn Meader's Gift Shop, and later Kate Gannon's Gift Shop then Bill Vautier's Tea Rooms.

1585 "Austins" This house was built by Austin McGrath. He was a bachelor and lived there for a long time. Then Joan St. John ,who sold "Austins' about 2000 to Edith Strickland who had sold the shop opposite the hall to Debbie Lewis.

1588 National Bank Of Australasia. built by Bill Tebble [bachelor] in 1933 and closed in 1975.

1588 Telephone Exchange. In 1973 an Automatic Telephone Exchange built

1588 Charlie& Beryl Drayton's Shop [Their daughter was also Beryl, and she married Charlie Maxwell [Tractor mechanic] lived at Barongarook.

1590 Way back in history this was Brown's Butcher's shop. Part of the Butcher's shop was on Gary Curtis's block.(Gary Curtis's block did not have any buildings on it during the period 1990 - 2010} J.C. Griffin had a Produce Store {"The Old Barn"] in the early days. Then Houghton's. P.E Callahan used to get his hair cut on Houghton's veranda. Then Charlie & Beryl Drayton built their house between the two. Bill Pyle once lived on this site.

1592 is a vacant block which used to be owned by Mr. Gary Curtis.

The New Fire Station was built in 2008 opposite W .P. & F.I. Callahan's Brick house built in 1980.

1609 Next to the new Fire Station is the house Thomas Charles Maher built. His wife's name before they were married was Winifred Helen Balcombe. [She was born in 1906]. Thomas Charles Maher's father's name was also Thomas Charles Maher[Died in 1962] Tom & Winnie's house was sold to Mrs Stocks.

1615 Eric & Audrey Stephens 'house {Audrey was nee Sanderson] On this block once stood the old church, which was used as a school, before the school was built on the corner. This old church building ended up on Hurst's property.[Chas & B. Neale]

1620 Merv Hinds , later Bob Norman's Brick House set on about 100 acres.

1626 Geoff Law [teacher] and his wife lived here. Geoff was the brother of the Antarctic Explorer. Then Elvins ["Snow"] & Dorrie Marendaz Elvins died in in 2001 ; then Bill & Fay Callahan bought 1626 [This was the site Hayden's Store, and a bank beside.]

1630 Blackwood Bill Hayden built this house in 1905. His son Joe was born in 1908. [Joe was actually born in this house] Jack Hayden lived next door where Hayden's Store was. Joe Hayden's wife's name was Margaret [nee Napthine]. In 1931 Hayden's sold to Pugsley, who built a private tennis court next door. Pugsley's tennis court was quite close to the public tennis court, which was used till about 1980. The courts are still there in this year [2010]. And although they are no longer public courts , and are in private ownership, they stand as a reminder , to many people of wonderful times spent playing competition tennis.

1665 "Frog Inn" Bill & Alice Day. [who used to live about 3 miles closer to Forrest , up on the hill] [Bill died in 1956 Alice died in 1999] Bill Day called it "Frog Inn" because the frogs in the dam kept him awake all night. then Ernie & Evelyn Biddle .

Opposite 1665 was owned by Halls Then Arthur Wallace then Alec & Eileen Callahan [nee Shanahan] On this corner Mick Tonkin had a house and garage where he built a car called "The Bluebird" .The road now goes over where the Bluebird was built. Mick Tonkin also, at various times had a garage in Forrest -Colac Road, near Meadowell Road, and in Birregurra.

1785 "The Ponds" Gus Hall then Bill Day. Bill had a son called Greg and his daughter [Dawn]married Colin Moyle who taught at Barwon Downs School then Bob Murdoch then Martin Tracey (From W.A.} then Billy Maguire then Graeme {"Grap"]& Lois Clissold nee Maguire then Warrick Balcombe then Brian Bean.

Kings Creek (flows into East Barwon River] starting at Brian Beans and going upstream Jim McCann [unmarried] sold to Steve May sold to Walter John Lidgerwood.("Dinny"}

Further up Wrights who sold to Jim Harrington. Then upstream of them Amedroz who sold to Walter John Lidgerwood ["Dinny"] Further up Mr & Mrs Black and their daughters.

1860 "Glenleven" Bill & Mary Muir . Bill was killed in a tractor accident on Slaughterhouse Hill, which is the hill you go up after crossing the East Barwon heading towards Barwon Downs Township. Mary later married Bill Bligh.

Seven Bridges Road

215 "Jubilee" Box, Jack and Gladys Seebeck,

Callahans Road

120 "Nara" [previously called "Cockatoo"] Callahan Family (for 100+years) house built approx 1933. Phillip was a popular name for the Callahan Family. Phillip V born 1966, is , in the year 2010 Lieutenant of The Barwon Downs Fire Brigade. His initials are P.J. His Father Phillip IV Born 1937 was Fire Brigade Captain from 1991-2003 .His initials were P.E. The father of Phillip IV , was Phillip III, whose initials were P.T. P.T. married Iris Maud Windsor. from Launceston.

105 "Tallandoon" Callahan Family (For 100+ years house built 1902 when Philip Callahan married Lillian Maude Rabbage, Murray remained there after his marriage to Eva Quigley and then built Inverness in 1964

Bill Callahan's Saw Mill was situated at the South-East corner of Hinds Property.

Callahans Lane.

"Inverness" original home built approx 1860.Philip and Anne Callahan [nee Chisolm] lived there after their marriage, later Jimmy Callahan, Philip and Lillian lived there after Murray and Eva Callahan married

50 "Inverness" brick house built 1964 by Murray and Eva Callahan.

55 "Brae Heid " (see notes on Page 3]

"Glendalough" Between Inverness and Strathmoyne] Patrick Callahan (unmarried) was incinerated

when house burnt down. This property was later owned by Col Griffin Then Haydens.

140 "Strathmoyne"" Rory Callahan " then Frank & Grace Callahan. Then Henry Buckingham { whose wife was a teacher} then Mr & Mrs Daffy[nee Drake], then Les & Jan Flegg [1975-1983] then Dalterio then Frank & Jean Whitehead [for 18 months] then John Waddell bought this property about 1983 then P.J. Callahan & his wife Leanne [nee Brown] Leanne is currently Secretary of the Barwon Downs fire Brigade in the year 2010.

Les Newcombe lived almost opposite the Catholic Church, in the Tally man's house or the Sawyer's House. Both were mill houses.

209 Catholic Church.

210 Neil Curtis then G. McPadden

215 "Tara." Bill & Ellie Hayden then Jack & Ellen Taylor. Jack was born in 1914 and his full name was John Gabriel Anderson Taylor. Jack and Ellen raised their two daughters at "Forest Home" in Griffin Road.

Wallaces Road.

44. "Moolah." Selected by Cameron. then Arthur& Christine Wallace then Charles & Edith Maher [nee Green]

Also , near the gate to "Moolah" was William & Doris Maguire's house where they raised 10 children. Yvonne, Wilma, Arthur ["Wacker"], Alan Reginald[["Slick"], Margaret, Alison, Ian["Cindy'],Janice', Jennifer, Leslie William, Bill & Doris had previously lived at "Riverdale' in Telegraph Road, so the children now were able to walk to school. In the past they had to get to Wjne Shanty corner, and get a ride in Mrs Wickham's Ford Prefect. William Maguire who died in 1971- grew potatoes and peas. He was on the Barwon Downs School Committee for over 30 years.

In about 2007 a house from "Duck Ponds" was brought up and put very close to the site of the Ringwood Timber Mill (Coopers] It is now a holiday house It is .No.11 Wallace/s Rd.

DEWINGS BRIDGE ROAD

"Fairbank" William Lidgerwood[Mona's uncle.] (I will have to check my notes if house was moved to Birregurra)????

"Merribanks" [On Dewings Hill] First settlement Dewings then Robert & Martha Lidgerwood. When Robert died, her sons built a cottage on the property for her. Martha, Edward, and Daisy Lidgerwood lived there until Edward {Ted} was killed at Colac East Railway Crossing. Then "Merribanks" was leased to Walter Lidgerwood. When Martha {Robert's wife] died" Merribanks" was sold to Martha's nephew F.J. {Jim} Dorman [Died in 1957] who was Joan Beach's father [and Percy James Dorman's father] Then Joan sold to Colin Griffin. Then The Roberts Family. The house was moved to next to the Police Station in Birregurra.

"Paraparap" Henry Dewing [Dewing's Hill]

Opposite School Plantation in 1915 was W.E.Stevens

Opposite State School Doug Anderson.

640 "Garah "

520 "Nardoo" A. Childs. [In 1915] then Reg Wilson Then Joe Szczepiak farmed there from 1974 to 1984 Len & Marj Crabbe bought "Nardoo" in 1984.

545 "Glenlaryn" Pat & Patrica Callahan built when they were married. place. Pat & Patrica had 6 children Marie was the eldest. One of the sons, Chris Callahan, grew up at "Glenlaryn" [He later married Irene Szczepiak and lived at "Fargo Minder".] Irene was the daughter of Joe Szczepiak, who farmed at "Nardoo". Patrick's mother was Mary Ann. Later Dom & Marie [nee Callahan] Lammana

Opposite" Fargo Minda " George & Muriel Curtis . Muriel was nee Callahan. Muriel died in 1995. George died in 1973.

Racecourse

420 "Branton," Mrs Ercille Crabbe,

"Culliamurra" Lot 2. Henry

Barwon Water Pumping Station

605 Cliff & AliceTaylor. Then Neil & Sue Cook . (Neil was a butcher, always known as "Cookie"]

285 "Cadarga" Calverts{ who had a race horse track there } then Balcombe then Col Griffin.[bachelor] Col sold and moved to Torquay. " Cadarga" means Natural Springs.

265 "Laravale" Mervyn& Elsie Hinds. (House moved to 1695 Barwon Downs/ Forrest Rd. 2009)

180 "Wilgunyah" Kath and Betty McPadden, Bob's sisters. (both unmarried) Their mother. Daisy, came from Wahgungah near Rutherglen, Victoria, so the name Wilgunyah was created from that.

In the 1940's Liz King and her sister Lucy lived on the bend near "Wilgunyah"

170 "Duck Ponds" used to be part of "Studbrook" until it was sold in auction in 1903. In the year 1910 Robert McPadden Senior and his wife Daisy, moved into" Duck Ponds." Daisy came from Wahgunyah, near Rutherglen. Bob McPadden Jnr. [whose full name was Edward Anthony McPadden] and his wife Diane, lived there. Later their eldest daughter Joy. Joy is a very good artist. She moved to Geelong in about 2004. Harry McPadden who was another brother ,was born in 1910. He was in the army in the second world war. He married Ethel Tyrell [Roy Tyrell's daughter] from Forrest, and they lived for a couple of years in another house on "Duckponds." In the year 1947, Harry and Ethel purchased "Rathrippen " from Ruby Evelyn Taylor. [who had married Herb McPadden in 1941.]

175 Jimmy & Flora Callahan lived opposite Liz King.. Merv Hinds moved into that house after Neil

[Merv's son] got married.

Creamery Road.

115 "Hillcrest " Then renamed "Cadarga" Jim Griffin [Jim had only one child , Robert] then Duncan & Kirsty Tuck purchased this farm in 1963.

90 In 1993 Duncan & Kirsty built a new brick house across the road from their farm on one of their paddocks, and moved in there and sold the rest of their farm. In 2009 they sold their brick house and moved to Geelong.

"Braeside "Bill Green. This property was probably situated between Clarrie Green's["Heath Vale" and Duncan & Kirsty Tucks.

150 "Leitham" Jack King then then Steve May (unmarried) then Gladys Green owned "Leitham" in the early 1950's and rented it to Leo& Ann McGrath [nee Callahan] Bert White who married Wilma Maguire bought Leitham from two of the Green sisters in 1954. Bert & Wilma had a Jersey stud. They sold to David Maughan in 1965. Then Ted & Norma Freshwater, Emile Daniels, Then ------& Ros.[nee Brown] Monahan.

The Creamery had a water wheel to turn the separator, and I think the power to turn the separator was the water flowing through a pipe in the Creamery Dam wall. The creamery dam and swamp were filled in years ago, and would now be part of "Leitham" paddock. Timmins Creek may be seen near" Leitham "front gate. The Creamery was situated at the junction of James Rd and Rowlands Rd. and Creamery Road. There used to be thick Ti-Tree in this area. The swamp used to flood out across the road.

Mahers Road.

13 Clint Stevenson (unmarried)

20 "Fair View" In 1890s Alan Hurst who married Melinda Fletcher, they had 8 children and in 1920s

retired to Colac and their son Clare who married Edie Rolfe (a teacher at Gerangamete) lived there,

then Charles & Beatrice Neale. [Who bought this property in 1958]

80 Eric Gouley Then Henry Pearce [rented]

125" Brooklyn "Mclennan then Alec [Died 1970] & Eileen Callahan then Noel & Marie Callahan [who sold in 1987]

200. Len Sturzaker and his family of about 7 children . One son Alan was always known as "Joe"

295 "Spring Glen". Rory or was it Kenneth McLennan then Washington then Tom [died1962] & Ruby Maher] [Ruby was nee Cook. born 1903 } Thomas Maher bought "Spring Glen" in 1914 Then Max & Coutts Then Lew & Edie Allitt (now Barwon Water}

Stevens Family ? Allison Family ?

Griffin Road

"Forest Home" Sam Taylor then John Charles Taylor Then Keith Taylor

"Drummoyne "Jack Taylor (Died 1911) Then John Charles Taylor & Gertrude [Gertrude came from Sydney]

130 "The Range".. Dosh McLennan then George Taylor then Gabriel Taylor then William& Isobel Cunnington (came from Sheoaks near Geelong in 1929) then Bill & Alma[nee White] Hannam then Lance & Gwen Parker then Jos & Winsome [nee Dare] De Jong bought "The Range" in 1965 and sold it to Barwon Water in 1999.

Taylor's Road.

"The Hills " Selected by Neil Mc Sporran then John Chas. Taylor then Keith Taylor then Gordon

Bridgman (lived there in 1963] Then Albert Ryles [bachelor] then Ian Jones (who subdivided it }

now Barwon Water.

85 Jim Allen then Clarrie & Vera Johnstone then Jeff Sewell then Gordon & Beryl Zappelli then

Harry & Eileen Scouller John & Sue Picken

185 Bridgman sold 10 acres to Warnock

Wickham's Lane

Walter John Lidgerwood who married Hannah Duck . Walter John [1884-1964] was known as "Dinny" This house came down from King's Creek} Hannah died in 1957. Walter John & Hannah were parents of Joyce Harding and and Mona Stephens and Alma Murdoch. Bob Murdoch played football for Hawthorn in 1932, worked for Joe Hayden and Frizons and coached Forrest F.C. .Bob Murdoch's son, Robert, won the 1961 Victorian Light Heavyweight Championship. Dinny was born at Murroon in 1883.

"Listerlin" Chisolm then Frank & Edie Callahan the Arthur & Victoria Wickham. Arthur died in 1975. Victoria died in 1966. One house on "Listerlin" had been brought down from Taylor's Road. Keith Taylor sold a block up here to Tommy Slater. Keith Taylor married Betty Wickham who was Arthur & Victoria's daughter.

Wickham's Road.

155 "Maxwelton" House built by Alisair&Nellie Maxwell then A & L Maxwell then Hoopers then Bob Matchmess& Erica Mooney now renamed "Bexley Farm"[across the road from "Sunnybrae"]

"Hillside" George & Mabel Wickham [nee Brien] [Their son, Kevin born 1939 was
 Cox Australian Rowing Team World Championships Lucerne in 1962 and Tokyo
 1964 .then sold to Angus Bell then Bill & Sheila Murnane

"Wattle Wald" On Right Hand side, going down . House built by Dave Maxwell then Chas.&Alistair Maxwell then Bruce Dowling then Chris Mulder then Dean & Ann Kruger. House demolished about 2008

185 "Hi-View" House built in 1965 by Alan & Lorraine Maxwell [nee Howard]

180 "Sunnybrae" [same side of road as "Hillside"] Chas. & Doris Maxwell then Chas. & Beryl Maxwell Further up Wickham's Road [on the left hand side going up] farmed Arthur & Victoria Wickham.[nee Norman] This property was also known as "Wales". George & Arthur Wickham were brothers.

Mc Laughlin's Rd.

"Kilgarten" William McNama[bachelor] who was burnt to death in 1949 when the house caught on fire. Peter Strickland's mother and father perished also in this house fire. Peter went to relatives in ------to be brought up by them, and later came back, married Edith Wood, from Forrest, and he and Edith owned and operated the Barwon Downs Store for 31 years.

"Heatherly" Frank & Stella Green [Loma's father]

"Bonnie View" Don Green. [Loma's Brother.]

McPadden's Road

"Rathrippen" Herb McPadden married late in life, in 1941, then Harry & Ethel McPadden who bought from Ruby Evelyn Taylor [Herb McPadden's widow] in 1947. Then Graeme & Marie McPadden

225 "Wild Cherries" W.E. McPadden then Derrick McPadden (Graeme's Brother] built the house. Derrick called it "Wild Cherries' because it had been part of "Cherry Tree'

20 "Range View" Fred & Elizabeth [Crabbe] Green; Harry & Beryl [Paton] Green. Harry & Beryl's house moved to Elliminyt.; then Noel & Julie Green. "Range View" is opposite Murroon Tennis Courts, and also opposite Noel's fathers [George]

Roadknights had 110 acres next to Greens.

Rowland's Road

70 "Heath Vale" Charlie & Maggie Green. [nee Hewlett] on 66 acres. Then Clarrie Green . Clarrie died in 2009. He was greatly interested in local history, and left lots of notes with Birregurra History Society.

Neck Track

Neck Track is called that because where it goes over the range , towards the coast, it

narrowed down to being barely wide enough for a horse and buggy to pass through.

20 "Roseburn " Rory McLennan. then R. Griffin then Harry Troy's hut. Harry was a bachelor. then Henry Armistead , whose children went to Barwon Downs School in the 1940's The main income of the Armistead family was from their apple orchard.

Birregurra- Dean's Marsh Road.

290 "Gifin" Chappell

840 "Elderwood" Tom & Kath Darcy. Tom was a member of Victorian Parliament.[1958-1970]

420 "Como" [named after Como south of Perth W. Aust.] House built by Clayton.

535 "Daraga" Harold Brien grew up there. He married Muriel.

"Narrdoo" Birregurra-Deans Marsh Rd. Tom McDonald then Duncan McDonald then Chas. Stennholt. Then Joe Dunse who came from Pennyroyal. Joe Dunse built the house in the 1940's 680 680 "Hillcrest" John Brien and Emma [known as Kitty nee Dunse then Ian and Nola Brien.[Nola died in 2009]

Colac- Murroon Road

560 "Bonnie Brae" selected by Dunlop . Howe then Albert & May Bowtell. [May was born in 1907] Bowtell's came to "Bonnie Brae' at Christmas 1950. from Pomonal, near Stawell.

750 "Dundonell Desmond Theo ["Goodie"] Phillips sold this property to Bill Phillips'

father. Goodie then went to Dean's Marsh where he farmed for many years.

Others

Murroon Creamery James Road)

"Happy Valley" Kevin & Kath. Shanahan. Kevin's brother Jack owned" Brae Heid"

200 "Murrdene" House built 2009 { Completely powered by solar, one of the first in Murroon District]

"Wattle Grove" Deans Marsh [Smith]

30 "Brimbadeen" Loves Road Frank Williams. Then, when sold a new House built 2009. Brimbadeen is aboriginal for 'not a bad view'

125 "Banjil" [Wedge-tailed Eagle] House built 2009 This is the third house, completely powered by solar energy, to be built at Barwon Downs. The First was 200 Mahers Road built about the year 2000, it has a curved roof. The second house was built on the site of "Spring Glen" at 250 Mahers Road in the year 2009. This house overlooks the weir on Callahan's Creek. Callahan's Creek contributes a good quantity of water, each year to Geelong.

Beryl Wallace married Alan Taylor Went to live in Bli Bli Queensland.

Bert Taylor married late in life. He married Mrs Beaumont who had two children from an earlier marriage. Went to live in Queensland.

"Merry" Walters name was Lionell. He lived at Deans Marsh, and was a good friend of "Goodie" Phillips.. "Goodie's" full names was Desmond Theo Phillips He was called "Goodie" because he was such a good baby. "Goodie died in about 2008.

Murroon School. Peter Gannon built a hayshed on the site of the old school, in 2009. This is beside George Green's house, across the road from the tennis Courts.

The old Barwon Downs Tip was in Loves road. During the 1967 drought truck loads of cattle, were destroyed and buried here. At least 300 sheep and 800 cattle. Bennett's Bulldozer covered the pit.

Bramwell Duckett ["Tassie"] bought land off Jack & Ellen Taylor

14

Peter Strickland's father was Vincent Kenneth Strickland.

Ruby & Pearl Lidgerwood were twins and started Barwon Downs School in 1917.

Muriel Brien nee Forbes, who died in 2009, was married to Cyril Brien and lived first at "Fairholme" and then "Orana" Lidgerwood's Lane Birregura, where they brought up their five children.

Joan Colbert {nee Beach] who is Angela's mother told me that there were 3 Foster James Dormans. Three generations. Her Grandfather was "Grandpa Ham" [Hamilton Dorman]

Thomas Charles Maher had a son called Thomas Charles Maher.

There were 3 Robert Murdochs Old Robert and Young Robert and Little Robert. {Little Robert was born in 1940. His mother was Alma.

Frederick Callahan was at one time Feather-weight Boxing Champion of Australia. He attended Barwon Downs School. Fred was also the Manager of Holeproof.

Another pupil, Des Callahan is a Qantas Commercial Pilot, and his brother James is Mining Support Manager Caterpillar Global Mining[Australasian Division]

